# Colonial Interventions on Cultural Landscape of Central Sulawesi by "Ethical Policy"

# Impacts of the Dutch rule in Palu and Kulawi valley 1905-1942 (STORMA)

# Robert Weber, Heiko Faust and Werner Kreisel

STORMA Discussion Paper Series
Sub-program A on
Social and Economic Dynamics in Rain Forest Margins

No. 2 (April 2002)

**Research Project on Stability of Rain Forest Margins (STORMA)** 



Funded by the Deutsche Forschungsgemeinschaft under SFB 552

Participating institutions:

Institut Pertanian Bogor Universitas Tadulako University of Göttingen University of Kassel

#### The Editorial Board

Prof. Dr. Michael Fremerey Institute of Socio-cultural and Socio-economic

Studies, University of Kassel, Germany

Prof. Dr. Bunasor Sanim Faculty of Economics, Bogor Agricultural Uni-

versity, Indonesia

**Dr. M.T. Felix Sitorus** Department of Socio-Economic Sciences, Bogor

Agricultural University, Indonesia

Prof. Dr. Manfred Zeller Institute of Rural Development, University of

Göttingen, Germany

# Managing editors

**Dr. Siawuch Amini** Institute of Socio-cultural and Socio-economic

Studies, University of Kassel, Germany

Dr. Regina Birner Institute of Rural Development, University of

Göttingen, Germany

Dr. Günter Burkard Institute of Socio-cultural and Socio-economic

Studies, University of Kassel, Germany

**Dr. Heiko Faust** Department of Geography, Division of Cultural

and Social Geography, University of Göttingen,

Germany

**Dr. Teunis van Rheenen** Institute of Rural Development, University of

Göttingen, Germany

# TABLE OF CONTENTS

1. INTRODUCTION	3
2. PHASES OF DUTCH COLONIAL RULE OVER THE INDONESIAN ARCHIPELAGO AND ITS RELATIONS TO CENTRAL SULAWESI	6
2.1 EUROPEAN COLONIZATION	6
2.2 FROM STATE COLONY TO COLONIAL STATE	7
2.3 THE ERA OF ETHICAL POLICY	12
3. THE DUTCH CONQUEST AND ITS EFFECTS ON THE CULTURE LANDSC. OF THE <i>ONDERAFDEELING</i> PALU	APE 14
3.1 EXPANSION AND INTENSIFICATION OF AGRARIAN LAND USE	16
3.2 RE-FORESTATION AND FOREST RESERVES	20
3.3 COLONIAL IMPACTS ON MIGRATION	21
3.4 EDUCATION AND MISSIONARY ACTIVITIES	24
3.5 COLONIAL CHANGES TO INFRASTRUCTURE OF TRANSPORTATION	26
3.6 FORCED LABOUR UNDER "ETHICAL POLICY"	27
4. CONCLUSION	28
REFERENCES:	29
Keywords: ethical policy, Central Sulawesi, cultural landscape, Dutch onialism, 1905-1942	colo-

#### 1. Introduction

Whilst central regions of Indonesia have a long-standing history of scientific research of cultural geography, Central Sulawesi still represents uncharted terrain. The Dutch colonialists, who ruled the Indonesian archipelago from 1602 to 1942, largely ignored this region for centuries. When they did station colonial officials in Indonesia at the beginning of the 20<sup>th</sup> century (see fig. 1), the short interval of their presence (1905 to 1942) however left a legacy of enormous structural modifications to the cultural landscape. These effects were all carried out under the pretext of a so-called ethical policy. Post-colonial development of the region was thus shaped by Dutch colonial interventions, which provide a basis for explaining structures and processes of recent spatial settings.

The *memories van overgave*, reports prepared by the regional colonial officials, offer an abundance of data and information for the reconstruction of cultural landscape development in Central Sulawesi. However, they represent a one-dimensional view, namely that of the colonial ruling power. Moreover, these reports are very clearly structured that makes it on the one hand easier to compare developments over time but, on the other hand, makes them also a rather limited source. The appearance of erased passages in the reports reflects the censorship that limits the use of the sources as well. Nevertheless, the *memories van overgave* are, besides published sources, the only pool of relatively micro-level data that delivers information about the impacts of Dutch colonial rule on cultural landscape, and, additionally, one should not forget its importance of characterising the authors' attitude towards the "ethical policy" that is dealt with in this paper. Although other authors have already used them, no detailed analysis of these reports exists so far in reference to impacts on cultural landscape of western Central Sulawesi. They have been analysed for the Dutch colonial administrative unit *onderafdeeling* Palu<sup>1</sup> (Fig. 2, see also Weber 2000) under the special research approach of STORMA<sup>2</sup> sub-project A1.

The study of cultural landscapes, which is linked with genesis and therefore always comprises a historical (time) and a regional (space) component, represents an original geographical field of research.

With the colonial impacts on Sumatra as one of the bigger Outer Islands deal among others the publications of Reid (1997), Kipp (1990) or Thee Kian Wie (1989). Research results on cultural landscape of Bali and Lombok are compiled e.g. by Tarnutzer (1995) and Leemann (1976, 1989). Regarding Sulawesi, among others, Henley 1989, 1996a +b, 1997, Jäckel 1990, Tonelli 1992, Rössler 1997, Poeze & Schoorl 1991 or Schrauwers 1999 use a geographical or cultural anthropological approach. However, concerning the Dutch colonial era especially in Central Sulawesi the amount of publications is still quite small. While Coté's detailed dissertation (1979) engages only in the eastern part of Central Sulawesi, the very useful publications of Kotilainen (1992), Acciaioli (1989) or Aragon (1992) examine the western part of Central Sulawesi but dedicate only a small part to Dutch colonial period and do not portray

\_

<sup>&</sup>lt;sup>1</sup> Under Dutch colonial rule the Indonesian archipelago was divided into the following administrative units: *Gewesten* (e.g. Groote Oost), *Residencies* (e.g. Manado), *Afdeelingen* (e.g. Donggala), *Onderafdeelingen* (e.g. Palu) and *Landschappen* (e.g. Sigi-Biromaru).

<sup>&</sup>lt;sup>2</sup> STORMA (Stability of Rainforest Margins in Indonesia) is a DFG-financed collaborative research programme of the Universities of Goettingen, Kassel (both Germany) and Palu (Central Sulawesi, Indonesia), and IPB Bogor (Indonesia). Since July 2000, researchers of these institutions study interdisciplinary the processes of stabilisation and destabilisation in the vicinity of Lore Lindu National Park, Central Sulawesi. Sub-project A1 examines these processes in terms of cultural geography.

**Figure 1.** Chronology of Dutch conquest of the Indonesian archipelago (Missen 1972: 131 f, in: Dunn 1984: 161)

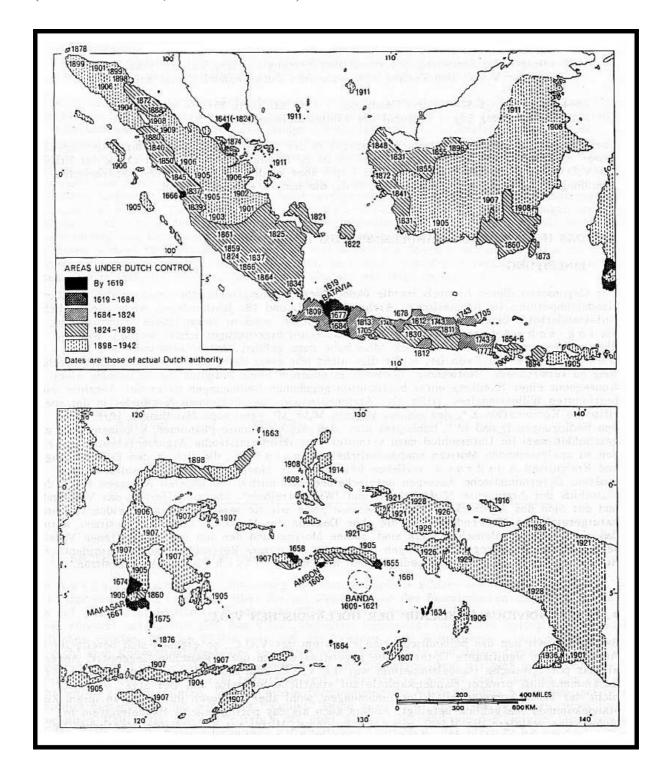
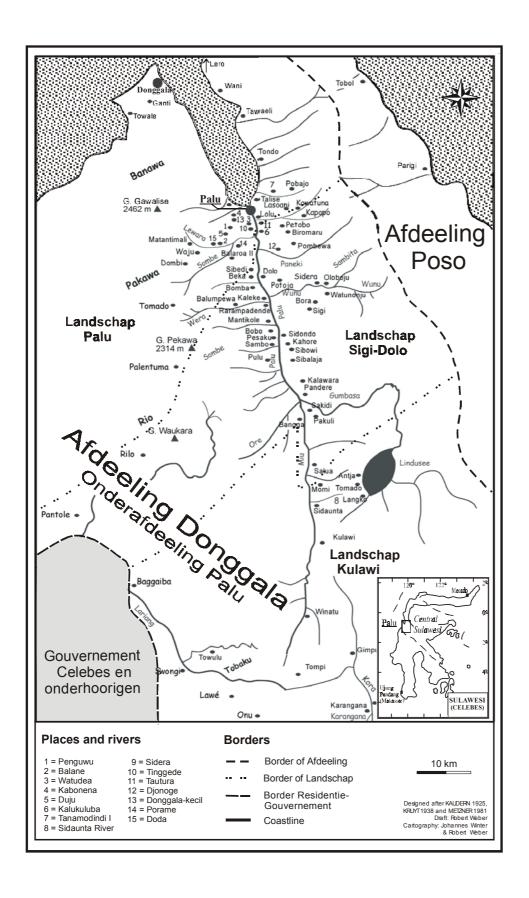


Figure 2. Dutch colonial borders in Western Central Sulawesi in 1938



the complexity of cultural landscape. Thus, this paper is to fill the gap of missing research of cultural geography on this topic.

In order to understand better the effects of colonial rule on Central Sulawesi and the specific role played by the ethical policy, a brief overview of Dutch colonial history in Southeast Asia should be given first (see also Table 1, page 11).

### 2. Phases of Dutch colonial rule over the Indonesian archipelago and its relations to Central Sulawesi

#### 2.1 European Colonization

The developments in the Indo-Malayan archipelago before the arrival of Europeans (see e.g. Kötter et al. 1979, Ricklefs 1981) left Central Sulawesi quite untouched. "In contrast to Java, Bali, and, to some degree coastal South Sulawesi, Central Sulawesi was little affected by Indianization during and after the first millennium A.D." (Aragon 1992: 105). In the deep valleys of Central Sulawesi - whose steep terrain continues to represent a problem for infrastructural developments to this day - the different groups developed their own languages and lived in isolation from each other for long time (Kruyt 1935: 586f). The territories of the rajas<sup>3</sup> of Palu, Banawa and Dolo situated on the western side of Palu River and Palu Bay and those of Sigi and Tawaeli situated on the eastern side were hostile (Kruyt 1938, vol. 1: 27). The Buginese did not seek closer relations with the people of the mountain regions (the term "toraja" was introduced for these groups by the Europeans) for fear of their supposed headhunting (Emmer et al. 1988: 216; Ricklefs 1981: 61f).

The Portuguese were the first Europeans to reach the Indonesian archipelago by navigating around the Cape of Good Hope. Like the Dutch who followed a little later, they were attracted to the South East Asian archipelago by hopes for a profitable spice trade. In 1596 the first Dutch trade ship arrived at West Java (Gretzer 1939: 20; Kötter et al. 1979: 78). On 20 March 1602, Joan van Oldenbarnveld's Dutch East Indian Company (*Verenigde Oostindische Compagnie, VOC*) was granted rights to the area between the Cape of Good Hope in the West and the Magellan Strait in the East. The policy of the VOC was brief and concise and based on the principle of few imports but expensive exports (Fieldhouse 1965: 97, 100). The actual pres-

<sup>&</sup>lt;sup>3</sup> Principals, kings.

The classification of the different language or ethnic groups of Central Sulawesi has always been subject of controversy (for the construction of "ethnic group" see Balibar & Wallerstein 1992). Generally, the term Toraja is used. According to Coté (1979: 42), Kruyt first applied this term to the tribes of northern Central Sulawesi in 1897. Together with Adriani, he called the eastern Central Sulawesi tribes "Posso'sch-Todjo'sche groep", "Oost-Toradja groep" or "Bare'e-Toradja" and the Western tribes "Parigi'sch-Kaili'sche groep" or "West-Toradja groep". This was completed by the "Sadang-groep" which was situated to the south of this area (Adriani & Kruyt 1912-1914, vol. 1: 3). According to Vrokklage (1936: 227) the word "Toraja" is composed of "To", which means "human being", and the Bugis-influenced "raja" in order to denote "Toraja" as "highlander" or "remote human being". The word "raja" has the same meaning as the Malayan word "dajak" which is used in a similar way to name the mountain population of *Dayak*. Coté (1979) was perhaps the first non-Indonesian to use individual language group names for a more precise description of the people of this area. Kotilainen (1992:16) points out that Central Sulawesians never used a single term to denote all groups of this region. Since the universal term "Toraja" however was used in primary and secondary sources until the late 1970s, which renders a precise differentiation of peoples impossible, the term is also used here, although the generalized meaning of "Toraja" must once again be underlined.

ence of the Dutch in the archipelago was thus restricted to Java and individual ports like at Ambon, Maluku Islands. After the conquest of Malacca in 1641 (at that time an important commercial centre for the whole of South East Asia), the Dutch commercial realm rapidly expanded from Ceylon until Formosa. Even Makassar in South Sulawesi, which served as a refuge to all forces hostile to the Dutch, was conquered by the Company in 1668 (Kötter et al. 1979: 78ff).

First indirect impacts of Dutch rule on cultural landscape of Central Sulawesi were thus created by the migration of Bugis people from South Sulawesi. After the Dutch conquest of Makassar, many Bugis fled to Borneo or Malaya. Others took refuge at the Ternate (Maluku)controlled coasts of Central Sulawesi (Kotilainen 1992: 46). As early as the 17<sup>th</sup> century the present provincial capital of Palu was considered an important port in maritime trade traffic (Aragon 1992: 136). In 1684, the area fell to the VOC but remained subject of the Sultan of Ternate and was put under Makassar rule of South Sulawesi in 1710 (Wichman 1890: 984). Meanwhile, the Company grew rapidly until the beginning of the 18th century. After securing a monopoly in the Indonesian archipelago, contracts of alliance were signed with native princes to implement the principle of indirect rule. One century after the establishment of the VOC, the Dutch – apart from Java - still controlled the so-called external possessions (netherl.: Buitenbezittingen; the so-called Outer Islands of the archipelago) via ports, as for instance Makassar in Sulawesi (Fieldhouse 1965: 89 ff; Kahn 1981: 189). Attempts at christianisation or assimilation of the population, i.e. by means of missionary schools were not made at that time. Fieldhouse (1965: 101) concludes that, "had the Dutch given up Indonesia and Far East Asia at the end of the 18th century, only slight tracks would have remained of their two hundred years of rule".

At the beginning of the second half of the 18<sup>th</sup> century the illusion of the successful commercial company still persisted. Apart from the shareholders, the Dutch state also profited from the VOC's success by enormous tax revenues derived from the Far East Asia trade<sup>5</sup> (Fieldhouse 1965: 102; Kahn 1981: 190). After 150 years of positive balance of payments, the debts of the Company grew, with shareholders increasingly growing richer at the VOC's expense (Fieldhouse 1965: 101). With the end of the Charter on 31<sup>st</sup> December 1799, the Dutch state took over debts and possessions of the VOC, thus marking the end of the "golden age" of Dutch colonial history.

#### 2.2 From state colony to colonial state

After the English interregnum (1811-1815 under Thomas Stamford Raffles), the new *Gouverneur-General* Herman Willem Daendels quickly reversed his liberal attitude upon arrival in the archipelago. Instead of abolishing forced labour, he extended it to include the Javanese aristocracy. While a certain respect was still accorded to the native princes at the time of the VOC in order to ensure their loyalty as intermediaries and controllers of the population, Daendels simply replaced difficult princes with others (Altona 1890: 18).

At that time, the Dutch intensified their rule by marking a turn from former indirect rule of the VOC towards a direct rule especially in Java, the core of the colony. By this, the Dutch did not only use stratetic ports for their trade but start to put more effort into the establishment of an infrastructue on the island. The takeover of the administration by the so-called *Binnlandsch* 

<sup>5</sup> The Far East Asia trade of that time represented one quarter of the Dutch export trade.

Bestuur<sup>6</sup> intended to make the state colony a colonial state that is able to exist independend from the Netherlands. But even after the Vienna congress of 1815, which once again permitted unrestricted Dutch expansion in the Indonesian archipelago, few port bases apart from Java, the Banda islands and Ambon fell under direct rule of the *Binnlandsch Bestuur*, the internal administration for Dutch East Indies, on the remaining islands.

With the lifting of restrictions for the spice trade, colonial interests shifted to the development of plantations. During the conversion to the so-called *cultuurstelsel* (forced cultivation system), which began in 1830, attempts were made to expand the Dutch direct spheres of influence. This however was largely limited to the island of Java (Sieber 1949: 165ff). The introduction of the *cultuurstelsel* by Johannes van den Bosch intended to secure the financial independence of the colony, a maximum expansion of plantations on Java, and the export of colonial products for the European market. Van den Bosch sought to achieve this by resorting to slave labour, which he preferred as a cheap alternative to free labour (Franc 1911: 22). Coffee, tea, indigo, sugar and tobacco were exported to Europe from that time. With the system of *cultuurstelsel* coffee became an obligatory crop on plantations on the west coast of Sumatra and in the *residentie* of Manado, North Sulawesi. Central Sulawesi however continued to be of little interest to the Dutch.

Apart from representing a new dimension of plantation cultivation Fasseur regards the *cultuurstelsel* as transition points to the official "racial" classification in the Dutch East Indies. This is because the introduction of this system,

"combined with all sorts of compulsory labour services, emphasized the seemingly unbridgeable gap which existed between Europeans and 'natives'. Let us quote J.C. Baud, one of the architects of this new colonial policy: 'Language, colour, religion, morals, origin, historical memories, everything is different between the Dutch and the Javanese. We are the rulers, they are the ruled.'" (FASSEUR 1994: 33).

The system of forced cultivation proved a gold mine for the Dutch state. As early as 1831, first payments could be made to cover VOC debts (Ricklefs 1981: 117).

Starting from the mid-19<sup>th</sup> century, the system of obligatory cultivation gradually ended. Caldwell & Utrecht (1979: 21) quote three causes for the collapse of the *cultuurstelsel*. Apart from a fall of coffee and sugar prices (97 % of the *cultuurstelsel* yields) and rising private business interests in the archipelago, the liberal spirit of 1848 also affected the centrally organized system of forced cultivation. Famines caused by cash crop monocultures (Gretzer 1939: 21) led liberal Dutch minds to propagate a more liberal economic course in the colony.

With some exceptions, the state gradually withdrew from active cultivation in the country. From then on, its action was limited to maintaining *rust en orde* (peace and order) as well as providing infrastructural developments. This opened the gates for "the great surge of economic activity that was to occupy the years until the First World War." (Prince 1995: 22).

With the opening of the Suez Canal in 1869, the number of Dutch keen to establish themselves in the colony began to rise. To meet these demands, enormous imports of consumer goods and substantial infrastructural developments were required. The Agrarian law of 1870 also guaranteed liberty and security of the entrepreneurs. Although only natives were allowed

<sup>&</sup>lt;sup>6</sup> Administration of inner affaires. The Dutch did not only want to control a few ports but also economic and infrastructure's development of the interior parts of the islands. For that reason a special administrative system had to be established.

to own land, foreigners were permitted to lease land from the government for 75 years or from native owners for five to 20 years (Ricklefs 1981: 118). "The gates were now open for the development of capitalism in the colony." (Kahn 1981: 194).

After 1870, the direct rule of the Dutch expanded to the large Outer Islands of Sumatra, Borneo and Sulawesi. Indigenous states were incorporated into the Dutch hierarchy as *Zelfbesturen* (autonomies) (Cribb 1994: 5). "By far the most dynamic growth of tropical export agriculture, however, occurred in the Outer Islands, chiefly in Sumatra." (Barlow 1989: 231). Plantations on Sumatra extended far into the island, and the Dutch expanded their plantations on Borneo, too. In South Sulawesi, they strengthened their sphere of influence, whilst Bali and the small Sunda Islands (Nusa Tenggara) to the East had already been subjugated in 1840 (Sieber 1949: 167).

According to Cribb (1994: 3ff), the 1880s were marked by an increasingly rapid change of the VOC's merchant's "state" to a typical colonial state. The most notable modifications began to appear from the second half of the 19<sup>th</sup> and particularly at the beginning 20<sup>th</sup> century. They became visible within three areas:

- 1) the colony's increasing independence from the mother country,
- 2) the increasingly complex and uniform structure of the administration, and
- a policy shift towards a paternalistic development policy from 1900 onwards.

The dual colonial state system, in which well-trained but nevertheless unspecialised European officials governed via indigenous structures, changed at the end of the 19<sup>th</sup> century. Newly created offices took over the co-ordination of special areas of administration such as finance or agriculture. The all-powerful *Binnlandsch Bestuur* thereby lost their importance (ibd.).

The position of the *Anti-Revolutionaire Partij*, which stated that natives in the colony had to be educated like children, became a moral yardstick for colonial policy after 1888, the year when this Christian-conservative party came to power (Coté (1996: 90). Kielstra (1922: 10) saw the main role of the colonial power in the Indonesian archipelago in rapidly enabling this region to gain the kind of prominence in global trade it is capable of based on its rich sources.

With respect to Central Sulawesi, the *resident*<sup>7</sup> Logeman (MMK 304: 164) later ascribes the backwardness, which some regions of the *residentie* still experienced - i.e. the major part of the *afdeeling* Midden Celebes<sup>8</sup> - to the century-long absence of the colonial power. Their interference and intensive intervention, he states, led to a favourable turn of events. These regions would however require administration by efficient officials, who could carry out their duties ambitiously and who would know how to lead the local administrators (*Zelfbesturders*). Difficulties in this area could also affect another desired factor, which was the preservation of peace in the colony in order to obtain good yields. As Kielstra (1922:16) states, there would still be a social problem. One must be mindful to avoid a situation where outsiders exclusively lead each enterprise and the natives are only involved as auxiliary workers. If such a situation ever occurred, then considerable dangers could ensue since the economic contrast between entrepreneur and worker would, at the same time, become a racial division between European and Native, a situation far more dangerous for peace.

<sup>&</sup>lt;sup>7</sup> Dutch ruler of a *residentie*.

<sup>&</sup>lt;sup>8</sup> The afdeeling Midden-Celebes was later called afdeeling Donggala.

In the last period of its rule in today's Indonesia (approx. 1890-1942), the Dutch-Indian colonial government focused on the emancipation of the native population. This emancipation should not be understood in an anti-colonial sense, but as support for the continued, centurylong existence of a colonial state that the Dutch were hoping for. This colonial state was to be based on the loyalty of an educated native elite. The effects of the colonial age on the cultural landscape and the population in the case study area in Central Sulawesi must be measured against this background.

In the 20<sup>th</sup> century, the direct sphere of influence of the colonial power was forcibly expanded to the Outer Islands. With the "pacification" of the external possessions and the introduction of the so-called Korte Verklaringen (short declarations) the Dutch finally distanced themselves from the policy of non-intervention practiced before. With the signing of the short declarations the zelfbesturende landschappen<sup>9</sup> were created, i.e. areas still administered by the local traditional princes as opposed to direct administration (as e.g. in the Gouvernement of Celebes in South Sulawesi). The Beginsel Programma by J. B. van Heutzs of 1907 points towards profound intervention within the traditional structures of the culture landscape in Central Sulawesi. This programme aimed to "improve" administration and jurisdiction as well as "den oeconomischen en socialen toestand der inheemische bevolking"<sup>10</sup> (Loze 1929: supplement 1) whilst at the same time avoiding violent interventions. This would require support by development "van de natuurlijke bronnen van welvaart des landes" (ibd.). With the signing of the Korte Verklaringen the created zelfbesturende landschappen agreed not to sign contracts with any other powers and to obey all instructions of the Dutch queen or her officials (Spit 1911: supplement VII).

Whilst christianisation, under the leadership of the Dutch missionaries Albert Christian Kruyt and Nicolaus Adriani, began in 1891 in the eastern part of Central Sulawesi and particularly the region around the Poso River, the remote mountain population of western Central Sulawesi was still relatively undisturbed. Kruyt and Adriani also rank among the most important contemporary researchers for the region south of Palu. Kruyt's "De West-Toradjas op Midden Celebes" for example, published in 1938, supplies interesting ethnographic sources for the present research.

<sup>&</sup>lt;sup>9</sup> Self-administrated "landscapes"; but the term "self-administrated" in this context excludes all emancipatory

Engl.: "the economic and social status of the local population".
 Engl.: "of the country's natural source of prosperity".

**Table 1.** Overview of the colonial development of Indonesia

Phases and events of the colonial development of Indonesia					
		Time	Whole Archipel	Central Sulawesi	
	70	5 <sup>th</sup> century	> first hindu-buddhist influences		
Pre-colonial Period		13. Jh.		<ul> <li>makassarese and buginese kingdoms and principalities in South Sulawesi</li> </ul>	
		14. Jh.	> realm of Majapahit (Java)		
		15. Jh.	<ul> <li>muslim sultanate in North Sumatra</li> <li>spread of Islam from West Java to East Java</li> </ul>		
		1511	> Portuguese conquers Malacca		
		1602	foundation of the Dutch East Indian     Company (Vereinigde Oostindische     Compagnie - VOC),     start of Dutch colonial rule		
		1605	> VOC conquers the fortress Ambon (Moluku Islands)	<ul> <li>principality Gowa becomes muslim</li> <li>area of power extended (a.o.) to Palu (Central Sulawesi)</li> </ul>	
		1641	> the Dutch conquer Malacca	- Oceanical Octaves	
	VOC	1648		<ul> <li>Central Sulawesi comes unter the rule of the VOC, but stays as a liege under the sultanate of Ternate (Moluku)</li> </ul>	
		1668	> the Dutch conquer Makassar	<ul> <li>Bugis flee from Makassar to Central Sulawesi</li> </ul>	
Rule		17. Jh.	<ul> <li>continuation of rule in Java</li> <li>control of sea trade between Ceylon and Formosa</li> <li>peak phase of the VOC</li> </ul>	> Palu becomes an important sea trade harbour, the interior of the island stays untouched	
		1710		<ul> <li>Central Sulawesi comes under the rule of the Gouvernement of Makassar (South Sulawesi)</li> </ul>	
Colonial	consolidation and cultuurstelsel	1800	<ul><li>closedown of the VOC</li><li>take-over of the colonial posessions by the Dutch state</li></ul>		
utch C	consolid	since 1830	> cultuurstelsel > continuation of the plantations in Java		
n Q	Liberal Phase	since 1870	<ul> <li>agrarian law in order to encourage private economy</li> <li>phase of liberal economy</li> <li>extention of direct rule over Sumatra, Borneo and Sulawesi</li> </ul>		
	Libe	1891		<ul><li>christianisation of the Poso region (Central Sulawesi)</li></ul>	
		end of the 19 <sup>th</sup> c.		> first Europeans scout in the area south of Palu	
	olicy	1899	> the article "Een Eereschuld" by C. Th. Van Deventer is published		
		since 1900	> phase of ethical policy		
	Ethical Policy	1905		<ul> <li>signing of the first short declaration (Korte Verklaringen) in Central Sulawesi</li> <li>start of direct impact on the cultural landscape</li> </ul>	
ese	nden	1942	> end of the Dutch and start of the Japanese colonial rule	> Japanese impact on Central Sulawesi	
Japanese rule and independen ce		1945	<ul><li>independence of Indonesia</li><li>Dutch wars of re-conquest</li></ul>		
		1949	> final admission of independence		

#### 2.3 The era of Ethical Policy

Two important components determined the last phase of the Dutch colonial rule. On the one hand, the rise of imperialism at the end of the 19<sup>th</sup> century posed the question whether the expansion of Dutch rule was an imperialistic act or not. On the other hand, the 20<sup>th</sup> century brought forward a new "ethical" policy whose elements were of great importance for developments in Central Sulawesi. This "ethical" policy was chronologically closely linked to the attempt to expand the area of interior influence. Fieldhouse (1965: 167) gives three reasons for the expansion onto the Outer Islands of the archipelago:

- 1) Pirate attacks endangered trade, so that the appropriate areas had to be secured by locally installed military forces.
- 2) Rebellious movements of native princes continued to endanger the stability of the islands.
- 3) The economic interests of the Dutch expanded, which led to the occupation of areas rich in tin and coal as well as land suitable for the cultivation of coffee.

"The economic expansion was export-induced", states Lindblad (1995: 17), and aimed at increasing the choice of export products. Doel (1994: 96) comments on the expansion to the Outer Islands:

"The expansion in Indonesian foreign trade was remarkable for both its strong momentum and its exceptional duration: about one-quarter of a century of uninterrupted expansion. It goes without saying that this expansion had a profound impact on economic structure in the regions immediately concerned, in particular among the Buitenbezittingen. Production became oriented towards foreign exports to an unprecedented degree and the Buitenbezittingen acquired their characteristic position as prime earners of foreign exchange in the Indonesian archipelago, a position which has since then grown permanently." <sup>12</sup>

The so-called 'peace policies' in Aceh and other regions of the Outer Islands represented a reorientation of the colonial policy in the Netherlands. In 1901 the journalist J. P. Broosthoft published a brochure titled "The ethical course in colonial policy", in which he demanded a larger sense of responsibility towards the natives in the colony and referred to "de edelmoedige drang van den sterkere om de zwakkere rechtvaardig te behandeln" (Locher-Scholten 1981: 177). Two years previously, C. Th. van Deventer had already condemned the exploitation of the colony in his article "Een eereschuld " and demanded both financial and moral compensation (Wedema 1998: 1). These two publications led to a changing point in Dutch colonial policy. When even the Dutch queen emphasized ethical considerations in her 1901 speech from the throne, Parliament also accorded room to ethical thought (Prince 1996: 35). Especially in the Outer Islands however, "development" of the colony based on enrichment with "western values" was to be preceded by "pacification", i.e. military subjugation and the installation of a Dutch administration.

"Max Havelaar", a novel published by Douwes Dekker under the alias "Multatuli" condemning the situation in the colonies disguised as an insider's report by a colonial official, accelerated the development of an "ethical" policy. The academic circle at Leiden in the Netherlands, whose members had pushed "ethics" to form a constituent part of colonial policy,

-

<sup>&</sup>lt;sup>12</sup> According to MADISON (1990: 326), the export surplus from the Dutch East Indies in the period 1840-1869 (*cultuurstelsel*) was much higher than that of other Southeast Asian countries. In addition, in the following period (1870-1912) it exceeded the surplus generated by any competitors. Between 1913 and 1938, the export surplus of the Dutch East Indies was the highest in Southeast Asia.

<sup>&</sup>lt;sup>13</sup> Engl.: "the generous drive of the stronger to treat the weaker fairly".

quoted Dekker with preference. However, according to Van Niel (1991: 22), this novel was actually interpreted unjustly as an accusation against the system of forced cultivation and colonialism itself. Although the opponents of the *cultuurstelsel* referred to this novel, Van Niel points out that "the little man was no better off under the new governing system; in fact, many would argue that he came to be noticeably worse off." (ibd.).

So, what was really the core of the "ethical" policy? Boomgard (1993: 248) comments that no targets were set in this context concerning national per-capita income, rice yield per hectare or infanticide. Politicians instead used the vague term of *Volksverheffing* (lifting the population from their situation). Cultivating sufficient food was, according to Prince (1995: 35), one of the central tasks of this welfare policy: "One did hope to achieve one's aims by agricultural research, by agricultural education and by agricultural extension."

A further central aspect of this policy was the "emancipation" of the native population. This was supposed to lift the local elite from their passivity in terms of economics and politics and to enable their greater participation in political life. However, this "emancipation" was not to extend as far as to undermine Dutch rule (Wedema 1998: 2). Van Hinloopen Laberton points out the small emancipatory content of the autonomy policy: "De Zelfbesturen o.a. in Celebes zijn volgens hem "willoze automaten" in de handen van een absoluut autocratisch bestuur. Hij noemt de Korte Verklaring een "contract van schijn"." (cit. op. Loze 1929: 24).

The "ethical" policy was conceived as "development aid" for the native population, while the *Gidslandsgedachte*, the concept of a guidance nation, was linked to a Dutch desire of a leading the way in terms of European 'ethical policy' (Wedema 1998: 18). The local people of the Nehterland's East Indies should be leaded by the moraly best European colonialist country. With Van Vollenhoven, who according to Kuitenbrouwer (1991: 322) attempted to legitimise the military procedure of the colonial power in the Outer Possessions with the designation of his country as the 'Jeanne d' Arc among the nations', the ethical policy was increasingly instrumentalised to maintain a certain image for the Dutch colonial policy.

The early years of the 20<sup>th</sup> century were characterized by a boom in sugar and copra production (see fig. 3), and thus, it enabled a partial implementation of the "ethical" policy. The situation of the colonial state however grew increasingly worse after the first decade. "Colonial Indonesia was bound to the Netherlands by burden of its debt", states Prince (1996: 67) describing the situation at the beginning 1930s. Goods from the Dutch East Indies were unattractive because of their high price on the world market, as a result of the link to the Dutch guilder. Even splitting the Dutch East Indian guilder from the Dutch currency did not substantially change the colony's situation. Due to its unilateral focus on the export of agricultural products and resources as well as its situation as debtor country, the 1929 economic crisis affected the colony particularly badly. Export prices fell more strongly than import prices and led to a progressive decline of the Dutch East Indies' terms of trade.

The following chapter will connect these overall political and economic changes in the Netherlands and in their colonial archipelago with their impacts on cultural landscape of the investigated area.

<sup>15</sup> Engl.: "The self-administrations, among others in Celebes, are, according to him, languid machines in the hands of autocratic self-administrators. He calls the *Korte Veklaring* a contract of semblance."

<sup>&</sup>lt;sup>14</sup> According to Dahm (1974) emancipation means the process of consciousness of the colonial population, which by western education and social uplifting led to consciousness of unity especially among their elites. This is not the same as reaching independence in anti-colonial sense.

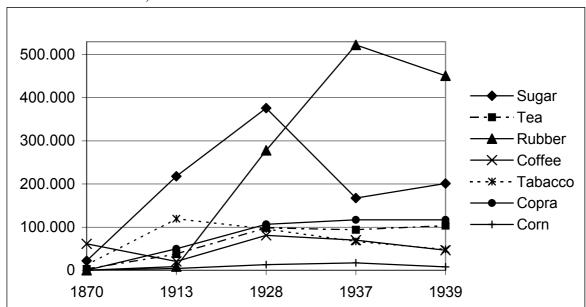


Figure 3. Export of selected agricultural products from the Dutch East Indies (constant price of 1929) in thousands of Guilders)

# 3. The Dutch conquest and its effects on the culture landscape of the onderafdeeling Palu

In the early 18th century, the magau<sup>16</sup> of Palu asked already for an intervention of the VOC against the pirates of Mandar. According to Acciaioli (1989: 76), the Mandar people devastated the Palu region so heavily that not enough coconut oil could be produced anymore to pay the contributions to the *Gouvernement* in Makassar.

Despite this early dependency of Palu from the Dutch rulers and despite the fact that Palu was already officially subordinated to the Netherlands in 1864<sup>17</sup> (Atlas van Tropisch Nederland 1938, sheet 10a), the direct conquest and the subsequent Dutch administration of that area occurred in the early 20th century following the "ethical" expansion and development aid politics. In 1888, Central Sulawesi was protected against England (Coté 1996: 93). In the region of Palu Bay, a *Posthouder* 18 was employed in Donggala in 1891. Two years later, the *afdeel*ing Paloebaai was founded, and another two years later the Posthouder was replaced by a Civiele Gezaghebber. The afdeeling Midden-Celebes was in stalled in 1904 comprising the districts Western Coast of Midden-Celebes, Palu, Poso and Parigi<sup>19</sup>. Donggala and Tawaelia came under the supervision of a Controleur in Donggala, while the areas south of the Palu

<sup>&</sup>lt;sup>16</sup> Ruling noble.

<sup>&</sup>lt;sup>17</sup> The residency Manado as northern part of Sulawesi was founded in 1824 as a part of the *Gouvernement* of the Maluku Islands. After the Dutch gave up the monopoly position of spice trade in the northern provinces it became an independent administrative unit in 1865 (Leirissa 1996: 267).

<sup>&</sup>lt;sup>18</sup> Stadthouder

<sup>&</sup>lt;sup>19</sup> In 1910, the reorgaised afdeeling Midden-Celebes comprised the following 34 landschappen: Westküste Midden-Celebes: Banawa, Tawaeli, Toli-Toli, Palu; Palu: Biromaru, Sigi, Dolo, Kulawi, Lindu, Tobaku, Benasu; Poso: Todjo, Lage, Ondu, Palandu und Lamusa, Bantjea und Puumboto, Pebato, Napu, Besoa, Tawaelia, Bada, Uma-Uma, Batudaka, Bobongko und Malenge, Walea kecil, Walea besar, Togean; Parigi: Parigi, Sausu, Moutong, Toribulu, Kasimbar, Sigenti, Ampibabo (MMK 303: 12f).

Bay (Palu, Sigi-Biromaru, Dolo and Kulawi) were governed by the *Controleur* of Palu (Acciaioli 1989: 73f). Whilst the *raja* of Sigi signed the *Korte Verklaring* already in 1904, Palu, Dolo and Biromaru followed one year later (Hissink 1909: 95).

The Dutch tried to conquest the Kulawi Valley in 1905 but failed against the natives of Kulawi who defended their land during the war at Mount Momi, the geographical border between Palu and Kulawi Valley. At last, the Dutch army, mainly consisting of Minahasa soldiers from North Sulawesi, could enter Kulawi via the River Miu in 1906. The take-over of the control in Kulawi happened without bigger incidents as the Kulawi people surrendered after the *raja* Towoalangi subordinated himself to the Dutch (Pamei 1997: 6ff). In 1908, the subjected *kingdoms* south of Palu signed the *Korte Verklaringen*. By doing that, the way was prepared for Dutch changes in that region.

After the conquest, missionaries, members of the army, natural scientists and anthropologists traveled to this region. Missionaries like Woodward or Loois studied the local languages and cultures. The army officer Hissink investigated the area around River Palu and to the South until River Koro, while Captain Boonstra van Heerdt was busy with searching for the spring of those two rivers. The geologist Abendanon studied Central Sulawesi in 1909 and 1910. One year later, Grubauer crossed the region coming from Poso via Gimpu (Kulawi) to Palu. Then, the American Raven was dealing with zoological collections of Lindu, Kulawi and Gimpu area. The Sarasin brothers, two natural scientists, mapped the watercourses along the so-called Sarasin line from Palu in the North till Palopo in the South. According to Kaudern (1925: 30), they were the first Europeans to visit Gimpu, Bada and Lebone.

In the second half of the 19<sup>th</sup> century, colonial offices in the Netherlands had to acknowledge that they were increasingly badly informed about the situation and the developments in the colonial territories of the Indonesian archipelago (Boomgard 1991: 24). This was no fault of technology since developments in navigation (steam ships, opening of the Suez canal in 1869) if anything accelerated the exchange between the Netherlands and the colony. Rather, the problem had its roots in the colonial government in Batavia, which had begun to rule without considering the interests of the Netherlands (see Cribb 1994). Colonialists were only concerned with safeguarding their own financial interests.

In order to counteract this increasing independence of the Dutch East Indies, the colonial Ministry issued a statement in 1867 that required colonial administrators to send regular reports on the situation in the colony to The Hague. Two years later, this new governmental regulation was implemented. These mailrapporten were sent from Batavia to The Hague, which now form part of an important source for scientific research. This source is the so-called memories van overgave, the reports of governors, residents and controllers of the individual administrative territories of the archipelago that were written upon leaving office as a report for the successors. Through these memories, The Hague was kept informed of the status quo and learned of alterations to e.g. infrastructure, settlements, population, migration, economics, trade and religion in the respective regions. These sources thus provide an effective overview of colonial interventions to the population structure and cultural landscape in Western Central Sulawesi at the beginning of the 20<sup>th</sup> century (see Weber 2000).

The effects of colonialism can be detected in the *onderafdeeling* Palu in almost all areas of the cultural landscape (see Table 2). In areas of social life such as religion, education and health care the Dutch colonial rule had also exerted its influence. The latter is not surprising when considering the 'ethical policy' of the early 20<sup>th</sup> century described above and its demands for classic development aid. Spatially, the Dutch colonial age most strongly influenced the north-

ern coastal region and the Palu valley of the investigation area. The Kulawi region in the south as well as the mountain areas was also affected by colonial measures. According to Acciaioli (1989: 83f), the area around Lake Lindu remained relatively isolated despite the substantial modifications in the surrounding countryside that took place during the Dutch rule and after Indonesia's independence<sup>20</sup>.

The most important effects can be noted in agriculture, particularly the complex irrigation systems, as well as in migration and traffic. There is however much interchange between the processes of colonial modification, so that a systematisation is difficult (see Table 2, page 18).

#### 3.1 Expansion and intensification of agrarian land use

According to Kruyt (1903: 91) the population of Central Sulawesi was not spread very densely. Only in the Palu valley would already live quite a lot of people, which did not mean an overpopulation due to the already existing sawah production. Hart (1853: 264) states about the Palu Valley: "Het land vertoont zich zeer vruchtbaar en wanneer de grond goed bewerkt wird, zoude hij ruimer voorraad, dan nu, van allerlei aardgewassen en vruchten kunnen voortbrengen, aan tropische gewesten eigen. "<sup>21</sup> However, according to Hart, the natives were lazy and sluggish and do only the things that are necessary for their daily life. Wichmann (1890: 984f) also describes the fertility of the valley but denies a bad character of the natives. In contrast to Java or Sumatra, agricultural production did not involve plantations under Dutch influence. Instead, old structures of ownership were largely maintained and the returns collected for the Dutch, primarily by using forced labour for road construction or through levying taxes.

In agriculture, the character of the colonial policy and especially its focus on production for export is demonstrated in several places. The colonial power began a large-scale irrigation of old *sawah* fields<sup>22</sup> and expansion of the total production area (see fig. 4). Contrary to the inhabitants of the Poso region, methods of paddy cultivation were already well known to inhabitants in Western Central Sulawesi before the arrival of the Dutch, as indicated by Valentyn (1724: 74f). According to Metzner (1981: 47), the introduction of the *sawah* technique dates back to the Buginese immigrants. *Sawah* cultivation was also established in the local *adat* (KTLVK 1911: 30f). To increase effectiveness, the Dutch heavily promoted the plough from the 1930s onwards (KIT 1203: 20), but uptake of this technique was slow (KIT 1206: 9).

<sup>&</sup>lt;sup>20</sup> For the effects of Japanese colonial rule (1942-45) see Weber 2000.

<sup>&</sup>lt;sup>21</sup> Engl.: "The land seems to be very fertile, and when the ground is cultivated, a big supply of different crops, as it is usual for tropical areas, will be able to be harvest."

<sup>&</sup>lt;sup>22</sup> In contrast to *ladang*, *sawah* is rice planted on irrigated fields.

Table 2. Effects of Dutch colonial rule on the cultural landscape of the *onderafdeeling* Palu

Consequenses of colonial rule to the <i>onderafdeeling</i> Palu 1905 - 1942				
Agriculture	<ul> <li>Regeneration of old and installation of new sawah plots</li> <li>Introduction of the plough (since 1930)</li> <li>Obligation of the households to grow coconut trees (copra = product for export)</li> <li>Undermining of subsistence economy by increasing dependency of capitalist product economy</li> <li>Introduction of intercropping systems (Maize on rice plots) in order to increase the yields per ha</li> </ul>			
Forestry	> Defining of forest reservations to prevent shifting cultivation and deforestation			
Migration	<ul> <li>Installation of a agricultural settlement of Christian Javanese people</li> <li>Forced resettlement of the mountain population to the Palu valley</li> </ul>			
Education	> Set up of a school system > Possibility of studying for the local elite in order to maintain loyal vassals			
Missionary	> Handing over of the missionary mandate to the Salvation Ari > No only religious orientation, but preparation for an effective colonial development > Destruction of traditional lowland-highland exchange relationships			
Transport	<ul> <li>&gt; Building and extension of a road network</li> <li>&gt; Main constructions of roads in the export products areas: west of Palu, east of Palu river (irrigation projects), Gimpu valley (landschap Kulawi)</li> <li>&gt; Motorisation</li> </ul>			
Finance	> Introduction of income, market and head taxes			
Forced services	> Introduction of heerendiensten (regional level) and kampongdiensten (local level)			

**Figure 4.** Sawah plots in Palu valley 1938 (Kruyt: 1938, supplement) Situatie kaart van de Vlakte van Paloe, opgemeten doorden landschapsopnemer van Paloe. Schaal 1:100.000. = auto-neg; \_\_ paardenpad; sawah; ==== waterleiding.

18

Since in many areas insufficient water supply represented the main obstacle for a rapid expansion of agricultural production, ambitious irrigation projects such as that of Fenger Petersen were implemented within the area of the rivers Gumbasa, Wunu and Paneki on the eastern side of the Palu plain in the beginning 1930s<sup>23</sup>. These projects, like those in other areas, were slowed by the need to economise, which had spread throughout the colonial territories with the 1930s economic crisis (see KIT 1202: 34). Nevertheless attempts were made to increase production as far as possible because "de bevolking kann thans sawahs aanleggen een rijst verbouwen op plaatsen waar dit te vonen door uitdroging van de naturlijke waterloopen niet meer mogelijk was."<sup>24</sup> (KIT 1203: 20).

In 1924, a sergeant was charged with the care for Da'a speaking people of the mountains west of Palu. Under his guidance, big sawah complexes were created between the villages Bobo and Sidondo in order to get tax incomes out of the yields (Kruyt 1926: 543).

"[...]enormous further areas of coconut were planted in Celebes (Sulawesi)", stresses Barlow (1989), and also in the afdeeling Donggala the coconut plantations increased, as Hengel (MMK 303: 26) noted already in 1910. Coconut trees existed already mainly in the Palu valley (Hissink 1909: 121). The cultivation of coconut trees was significantly influenced by a price boom for the export product copra as "copra is een voornaam artikel van uitvoer"25 (Hissink 1909: 121). The colonial administration determined that each household had to plant 50 coconut trees. With each addition to the family, this number was to increase by 10 further palm trees (MMK 303: 26). This highlights the shortsighted policy of linking increases in production to the situation on the global market. As a result, the population was frequently confronted with new instructions to change production. This link to the world market also led the local population to neglect subsistence production, which was also noticed by the Dutch: "Voor een blijvende vooruitgang in de voedselseitvatie in de Residentie Manado is het noodzaklijk, dat de sawahs uitgebreid worden. (MMK 308: 43). Successful agricultural export production was considered particularly dependent on the health of the population. The containment of epidemics and epidemic diseases was among the most important targets of the colonial public health policy. Medicine against malaria, which was a major problem in the lowlands, and other tropical diseases were provided by the Dutch (Grubauer 1913: 557f).

The progressive monetarization (Jäckel 1990: 113) arising from a growing anonymization and centralization of rule (Kruyt 1929) increasingly made the population dependent on the capitalist economy which undermined the traditional subsistence economy, but which did not destroy it at all. The example of the *onderafdeeling* Palu shows what Suryo (1987: 275) generally observed for the Dutch East Indies: "Rural development in the colonial period was to benefit the colonial rule and not the welfare of the indigenous people". Analysis of the sources reveals that Kolff's (1929: 116ff) positive picture must be treated with caution, at

<sup>&</sup>lt;sup>23</sup> The plan Fenger Peterson, which was eventually implemented on a smaller scale, aimed at converting the entire area between the rivers mentioned above to paddy fields (KIT 1206: 32f).

<sup>&</sup>lt;sup>24</sup> Engl.: "the people are thus able to open sawah fields and plant rice at sites where it was not possible any more because of the dry out of natural watercourses.".

<sup>&</sup>lt;sup>25</sup> Engl.: "copra is a main export product".

<sup>&</sup>lt;sup>26</sup> Engl.: "In order to keep up the supply of food in the *Residentie* Manado it is necessary that the sawah fields expand".

least with respect to the case study area, since private small farmers on the exterior islands opposite Java<sup>27</sup> were so strongly dependent on export.

Apart from rice, corn was cultivated under the Dutch as an annual crop. The colonial administration promoted the cultivation of corn on harvested *sawah* fields "*opdat op deze wijze grootere inkomsten uit den grond worden verkregen.*" (KIT 1206: 8). This intercropping system became increasingly more important.

Salt production also played a role in the regional colonial economic policy (MMK 304: 73; KIT 1198: 11ff). This partly overlapped with the cultivation of coconut trees, which was encouraged by rising copra prices. Great efforts were made by the colonial administration to promote salt production. In this, it relied on distributing the manufacturing plants to different places, so that local variations in precipitation could be exploited to guarantee a relatively continuous salt yield over the whole year.

The huge amount of goats and sheep, which were kept in the *onderafdeling* Palu, built a significant source of income of the indigenous population, especially after the fall of copra prices in 1930. The local climate and vegetation in the Palu Valley was, according to the colonial administration, ideal (MMK 308: 79).

#### 3.2 Re-forestation and forest reserves

In 1919, the colonial government ordered that a ranger should check the amount of forest in the *residentie* Manado. In the *onderafdeeling* Palu, three rangers were employed in 1926. The Dutch were interested especially to find teak (MMK 305:128). The colonial rulers also faced the problem of increasing deforestation in the mountains surrounding Palu valley due to slash-and-burn and the cultivation of *ladang* by the mountain population (MMK 305: 128f). Deforestation caused a reduction in available water for the numerous *sawah* areas in the valley. (KIT 1203: 15). The former fertile Palu plain became to a vast part a dry area covered by cactuses. Flood endangered *sawah* fields and tracks in the valley (MMK 305: 134).

The ranger's reports showed that there were no bigger areas, which were useful for timber exploitation. Building timber had anyway a very low price on the world market. Ebony was only found in the neighbouring *onderafdeelingen* Donggala, Parigi, Poso and Bolaang Mongondow. Rubber and rattan still existed in a vast amount in the hardly accessible mountainous regions but disappeared almost totally in coastal areas (MMK 305: 129).

These results were the foundation for several orders:

- The mountain forest in vicinity of areas under cultivation should be protected from deforestation; cut down at hills, which endangered the water supply for agriculture in the plain, should be re-forested.
- In order to inform the local population and the colonial officers these areas should be marked.
- Within these borders, no tree was allowed to cut down anymore for cultivation reasons<sup>29</sup>. All forest areas on good soils should be used for cultivation.

<sup>&</sup>lt;sup>27</sup> According to Kolff (1929: 117), the proportion of the export yield from local agriculture in the so-called Outer Islands rose from 10 Million Guilders in 1894 to 350 Million Guilders per year during the period 1925-1927. The corresponding amounts for Java are 7 and 88 Million Guilders.

<sup>&</sup>lt;sup>28</sup> Engl.: "in order to get a large output from the land".

<sup>&</sup>lt;sup>29</sup> Such restrictions conflicted with the traditional *adat* rights, which also regulated access to arable land (KTLVK 1911: 130f).

- In contrast to governmental exploitation of forest, the private one should be supported as much as possible, but national and local government had to get their legitimate share
- Exploitation of rattan or rubber<sup>30</sup> should be sustainable.
- Rejuvenation and forestation of timber of high quality that was important for trade (e.g. ebony) should be accelerated, whilst building timber should only ensure the supply for local needs.
- Roads and tracks had to be built in order to facilitate access to the particular forest areas (MMK 305: 129ff).

Unfortunately, the archival data does not give a detailed overview of the results of these plans. The re-forestation programme started in 1923, and it was expanded until 1926 (MMK 305: 134). The Dutch installed a protected forest border along the mountain ranges east and west of the Palu valley (KIT 1203: 15). In the regions Kulawi, Rio and Palentuma a forest reserve was not necessary as the relation human being to forest had been declared to be balanced (ibd.).

Re-forestation was taken to be as important as the irrigation programmes (KIT 1198: 17f). If the re-forestation of the slopes succeeds, "dan zal een prachtig bebouwbaar areaal kunnen worden verkregen en Paloe zal weer worden 'het land van melk en honig' waarover Valentijn reeds spreekt. "<sup>31</sup> (KIT 1198: 18).

The *memories* also deliver statements of one colonial officer who criticized that the reforestation and forest reservation programmes neglected too much the needs of the local population. The government reacted on these critics by expanding the programmes and restrictions (KIT 1202: 39).<sup>32</sup> As an example of a mixture of forest exploitation and reforestation Kruyt (1926: 543) mentions that in 1926 all Da'a speaking people from Pekawa till the border of *onderafdeeling* Donggala were forced to collect rattan, as they still had to pay about 100.000 guilders of taxes. Besides this, they had to work<sup>33</sup> on re-forestation areas twice a year (Kruyt 1926: 544). This handling shows exemplarily the exploitation of the local population.

## 3.3 Colonial impacts on migration

Resettlements initiated by the Dutch took place as inter-island migration or local migration as it will be described below. Forced resettlement of the mountain population had already preceded the forest reservation during early phases of colonial influence, especially down from the mountain range west of the Palu plain into the valley. A section of Adriani emphasizes the economic driving force of such colonial modifications and sets it apart from an "ethical" driving force:

"Een tweede, zeer belangrijke maatregel was het stichten van nieuwe dorpen. Binnen het grondgebied van de stam moesten alle dorpen van hunne heuveltoppen alkomen en herbouwd worden op vlakke, althans toegankelijke plaatsen, in de nabijheid van water en zóó, dat de groote weg, die door het gebied van den stam wird aangelegd, geen groote bochten behoefde te maken om alle dorpen van den stam te doorsnijden. Alle doorzettingskracht van den heer Mazee en alle

<sup>&</sup>lt;sup>30</sup> The export of rubber from *onderafdeeling* Palu increased from 1932 to 1934 by 50 percent (KIT 1203: 24). Rattan had only a good price in 1933 and beginning 1934. After that, this product had already a low price again.

<sup>31</sup> Engl.:" then, a great cultivatable area shall be able to get and Palu shall become again the land of milk and honey that Valentyn was already talking about."

The government also reacted by censoring parts of the *memorie van overgave* of this officer.

<sup>&</sup>lt;sup>33</sup> The workers were paid with maize.

overredingskracht der Zendelingen is noodig geweest, om te zorgen dat dit gebeurde. "<sup>34</sup> (Adriani 1915: 469)

The aim was to get the people settled down in the plain and cultivate paddy fields. When the Dutch finally recognized that the mountain population could not adapt to life in the valley, they permitted their return to the mountains, but not without introducing the limitations for the use of forest as described above. Migrations of this type occurred more notably on the western side of the Palu valley than on the eastern side.

One may ask why people settled first in the mountains and not in the lowlands where the relief makes agricultural cultivation easier. One reason can maybe found in the myths of origin that do not speak of the sea coast as starting point of the genesis of their ethnic group but mentions "a kind of ethnogenesis in the mountains" (Reid 1997: 61). However, a distinction has to be done between "maritime" groups like Bugis, Makassar or Mandar people who came from the South of Sulawesi on the one hand and the Kulawi or Kaili people of Central Sulawesi. According to Reid (1997: 78ff) different reasons for this ethnogenesis can be found: Danger of flood, labour intensive wet rice cultivation, diseases caused by unclean water like Cholera or Typhus or the strategic position in the mountains in case of war let the people settle down in the mountains.

The Dutch seemed to follow three targets by resettling people from the mountains to the valley. By doing so they hoped to be able to prevent further de-forestation, to rule the people in an easier way by concentrating their distribution on only a few villages<sup>37</sup>, and to drive the agricultural economy of the valley by planting *sawah*.

People of mountain settlements west of the Palu valley (Pekawa or Mamerak area) were resettled to the plain, e.g. to Sambo and Bobo (KIT 1203: 26; Kruyt 1926: 542). The migrants were hardly able to cope with their new situation in the lowland. Especially the climatic conditions drove most of them back to the mountains. The Dutch counted much more cases of death than of birth. <sup>38</sup> All efforts of the Dutch like the installation of barracks for the sick or interdictions (Kruyt (1926: 543) did not help to keep these people in the plain. The Dutch officer Vorstman stated, maybe stimulated by the ethical policy: "Men zou deze zielige menschen dan ook graag naar hun bergen laten terugkeeren" (KIT 1203: 13). A second statement of Vorstman puts his sorrow for the highland population into perspective: "Ik heb de menschen alle vrijheid gegeven, die ik ze kon laten, maar de belang van de 10 maal

\_

<sup>&</sup>lt;sup>34</sup> Engl.: "A second, very important rule was the foundation of new villages. Within the territory of the tribe, all villages have to come down from the top of the hills and be rebuilt on flat or at least accessible places near to water courses, for that the road, which is to be built through the territory of the tribe, does not have to go in too big curves in order to pass all villages of the tribe. All persistence of Mr. Mazee and all persuasion of the mission was needed to make that happen."

<sup>&</sup>lt;sup>35</sup> See Coté 1979 for the Poso region. Central Sulawesi is not the only region of Indonesia where inhabitants first settled in the highlands as Reid states: "During the rapid population growth of the twentieth century, the most significant migrations in Indonesia have not been of lowlanders into the sparsely settled highlands, as has been a marked feature in China and Vietnam [...], but the reverse. "(1997: 62).

<sup>&</sup>lt;sup>36</sup> This explanation of Reid misses an answer on the question why other ethnic groups chose the lowland for their settlements if there were so many reasons against this option. The sea orientation of population groups like the Bugis may be one answer.

<sup>&</sup>lt;sup>37</sup> Kruyt (1938, Vol. 1: 501) mentions an ignorance of the mountain population of living together in bigger set-

<sup>&</sup>lt;sup>38</sup> Kruyt (1926: 542) states that there might be a correlation of the bad physical condition of many people from the mountains with the results of a heavy dysentery disease where hundreds of people died.

<sup>&</sup>lt;sup>39</sup> Engl.: "One should then let these people return directly to their mountains."

talrijker vlakte bevolking gaan boven die van enkele bergbewoners. "<sup>40</sup> (ibd.) However, the migrants were allowed to settle down in areas below the forest restriction area, although tax collection became more difficult. Only Bobo<sup>41</sup> stayed populated by migrants from the mountains (Kruyt (1926: 543). Until 1936, only a small part of the mountain population was concentrated in villages (KIT 1203: 13). Although the Dutch colonial government tried to keep on concentrating the upland population, no further serious attempts of resettlement were undertaken (Kruyt 1926: 544).

A case of indirect local resettlement is reported of the village Rarangunau (east of Biromaru). After installing forest reserves that were of big importance for the water supply of the irrigation systems of Paneki and Wunu River, no more *ladang* fields could be allowed. Thus, the inhabitants had to leave the village. As the villagers did not want to settle down in the Palu valley, they decided to leave for Parigi (KIT 1203: 13). It is difficult to judge how much the Dutch forced the migrants to their decision as the sources miss additional information.

Immigration from other areas of Sulawesi due to colonial pressure is not documented in the sources<sup>42</sup>. For administration, the Dutch used the South Sulawesian Bugis as they "were recognized as a political counterweight to the recalcitrant indigenous Kaili rajahs." Acciaioli (1987: 4). As Bugis were already resident in the northern part of the Palu plain since the 18<sup>th</sup> century (KIT 1206: 6), representing a Muslim centre at the *landschap* Sigi-Dolo<sup>44</sup>, it seems to be unambiguous that the Dutch did not influence Bugis migration, at least directly. This population group had already held most of the aristocratic posts in the lowland of Central Sulawesi before the arrival of the Dutch (see Kruyt 1938, vol. 1). The colonial power enforced its indirect control of the indigenous population in the individual *landschappen* by means of autonomies, which were based on these aristocracies. This system of indirect administration enabled the Dutch to draw maximum profit from the colony with minimum personnel and financial expenditure by requiring individual *landschappen* to be self-sufficient. During periods of crisis, especially during the 1930s, these political structures in Central Sulawesi at least permitted the maintenance of the economic status quo.

Immigration from other islands of the archipelago was limited<sup>45</sup>. A destination of such immigration for example included Kalawara naputih (Palu valley), where Javanese began to settle from 1906. (MMK 303: 21). Shortly after the take-over of the administration by the Dutch, an agricultural colony of Christian Javanese was founded there under the guidance of the Salvation Army, whose numbers grew from 69 to 208 persons between 1922 and 1928 (MMK 304: 43; Metzner 1981: 51).

Under the influence of "ethical policy", this transmigration from Java could be understood as developmental aid project. The settlers were to pass their agricultural knowledge to the native population of the little populated Palu plain, especially in the cultivation of paddy fields (En-

<sup>42</sup> The Minahasa, who were employed in the administration of Central Sulawesi because of their loyality, had already been in the service of the Dutch before then.

Under the Buginese influence all Kaili speaking people of Central Sulawesi called themselves Muslims, nevertheless only a few villages in Sigi-Dolo accommodated faithful Muslims (KIT 1206: 6).

<sup>&</sup>lt;sup>40</sup> Engl.: "I have given these people all freedom that I could let them, but the needs of the 10 times more population of the plain go beyond those of some inhabitants of the mountains."

The sources give not hints for the reason that they stayed further on in Bobo.

<sup>&</sup>lt;sup>43</sup> Acciaioli's statement is based on Masyhuda, M. et al. (1977): Monografi Daerah Sulawesi Tengah. 4 Bde., Jakarta. According to this book (Vol. 1: 45) Petta Lolo, a Bugis noble, was nominated by the Dutch to became mayor of Donggala, western Palu bay.

Despite this the roots of the expanded *transmigrasi* programmes under president Soeharto date back to the Dutch colonial time (see also Boomgard et al. 1991: 55).

cyclopaedie 1921, Bd. 2: 257). The colonists got for example the order to support the Da'a speaking people building big *sawah* complexes in the Palu plain (see Chapter 3.1) But the project failed, not least because of the exploitation of the settlers by the Salvation Army and their reluctance to mix with the native population (MMK 305: 91). The Salvation Army owned all coconut and coffee trees and the colonists got only a small piece of *sawah* land and some cows. They had to work up to three days per week, partly paid, on the missionaries' fields. As a result, further projects of this type were not initiated. As settlers got unsatisfied, some of them moved as farmers to other villages in Palu valley (e.g. Sibalaya, Sibowi) and got well off. Others became servants in houses in Palu city. The rest of them became impoverished (KIT 1203: 28f). No other implementation of a transmigration programme of this type is reported in the sources for the investigation area.

#### 3.4 Education and Missionary activities

In order to "breed" a local administrative elite that could ensure the continuation of Dutch colonial rule in future centuries, an educational system was established. Based on a hierarchical model, the most important descendants, i.e. those of the indigenous administrators and aristocratic families, were to be given opportunity to study as long as subjects were relevant to the needs of the colonial power. In the *memorie* of commander Voorn these developments are exemplified by Donggala boarding school: "Het internaat van Donggala vormt nu de bibit, waaruit later de hoofden en Zelfbestuurders kunnen worden gekozen." (KIT 1198: 18f). Education of the 'common' population was advanced only to the degree that good soil management and the correct payment taxes were facilitated.

The attempt of the Dutch administration to secure their hold over the native population by indirect rule led to the preservation of many legal units that were determined by *adat.* "Aan de toestand is feitelijk niets veranderd, alleen heeft nu elk landschap een hoofdmadika<sup>47</sup>, erkend door't Gouvernement, terwijl 't ambt van tadoelaka vervallen is."<sup>48</sup> (Anonymous 1912: 13).

The Salvation Army was the most important institution that built schools in the investigation area. Education and mission of the people ran parallel when missionaries founded schools and churches at the villages.

On the other hand, the Dutch administration in Central Sulawesi strongly relied on the Buginese potentates, whose wielding of political power was accompanied by a spread of Islam<sup>49</sup> (Kruyt 1938, vol. 3: 10). This placed the colonial officials in a dilemma between the continued protection of rule and the strengthening of Christianity. In this context, Jäckel (1990: 113) points to the Dutch goal of rationalizing the traditional structures of power, which were characterized by a mixture of political and ritual or religious functions. The Dutch were keen to obtain control of the secular part, whilst the religious part was given into the hands of the missionaries, in this case the Salvation Army. The Dutch first asked Albert C. Kruyt, a Dutch

<sup>&</sup>lt;sup>46</sup> Engl.: "The boarding school of Donggala builds the seed out of which the principles and self-administrators can be choosen later."

<sup>&</sup>lt;sup>47</sup> *Madika* or *maradika* (in Kulawi and Koro region) are derived of *maharddika*, which in Malaysia and other regions of that area means ,free of slavery'. In Bugis language the word *maradeka* has the same meaning (Kruyt 1938, Bd. 1: 25).

<sup>&</sup>lt;sup>48</sup> Engl.: "The status has not been changed. Merely, each *landschap* does now have a *hoofdmadika*, appointed by the governor. At the same time, the position of *tadoelako* was abolished."

Issues of the *kampong* were subsequently only dealt with by the *madika* (inside the village) or *totuwa* (outside the village). According to *adat* the *tadulaka* were only consulted in case of war.

<sup>&</sup>lt;sup>49</sup> In the primary sources, mosques are mentioned quite early for the *onderafdeeling* Palu (KITLVK 1911: 113).

missionary, to lead the Christianization in western Central Sulawesi as he had done already in the Poso region in the east. However, Kruyt refused, and so the colonial government asked the Salvation Army to do this job (Aragon 1996b: 47). The Salvation Army wanted to change all aspects of traditional *adat* animism that did not fit into their own religion and to leave the other aspects untouched as the Salvation Army officer Roselund stated in 1933:

"Many officers seem to consider that the age-long customs of primitive peoples - so-called heathen customs - are all of the Evil One, and must therefore be rooted up. To my mind this is a great mistake. In the ancient customs of the Torajas in the interior of Central Celebes, for instance, I have found much that is good, and, if properly adapted, they will provide a structure into which one can fit all the new practices belonging to the Christian life - after the Spirit of God has changed the people's hearts, of course. "50 (cit. op. Aragon 1992: 168).

In 1922, most important centres of mission of the Salvation Army in the Palu valley were in Kalawara-naputih, Bora, Rowiga and Sidondo, whilst in the mountainous Kulawi region posts were installed in Kulawi<sup>51</sup>, Gimpu, Kantewu, Winatu and Lindu. Partly, also in Pakawa existed posts of the Salvation Army (MMK 304: 42). Four years later, 18 schools, which the missionaries had installed, existed in the Palu valley. However, their main place of action for the Palu plain stayed Kalawara-naputih, the transmigration settlement of Christian Javanese, and Kantewu formed a centre of mission in district Kulawi (MMK 305: 167). Just 18 years later, in 1931, the Salvation Army had 50 officers in 71 villages, keeping 18 schools for 1.300 pupils (ibd.: 172)

In the mountain areas, where the inaccessible terrain had even prevented the rapidly spreading Buginese Islam from gaining foothold until the early 20<sup>th</sup> century, Christian mission was increasingly pursued by the colonial administration (MMK 304: 42). However, Grubauer (1923: 147) mentions Islam as leading religion in the highland of Lake Lindu. Before taking over colonial control in the case study area, the Dutch had already sent missionaries into the mountain regions, especially south of the *onderafdeeling* Palu, in order to "prepare" the local population for colonization. However, the officers of the Salvation Army in Western Central Sulawesi did not set great store by pure religious mission. Instead, they were concerned with preparations for facilitating effective colonial development. This is exemplified in their handing out of gratuities (especially to the children), which later ended up back in the collection box of the mission, and thus acquainting people with monetarism. At the same time, the mission destroyed the balanced exchange of goods between the highland population and the low-land population. Dependencies created by the import of European exotic goods can be regarded as preparation for state colonial control (see Aragon 1992, 1996b). Aragon (1996b: 56) summarizes the effects of the activity of the Salvation Army as follows:

"In the precolonial Central Sulawesi situation giving <u>and</u> receiving were perceived to elevate the status of both lowlanders and highlanders. In the colonial situation the inability of highlanders to counter European gifts compromised their position as participants in an exchange relationship. Second, the Central Sulawesi evidence moves the concept of shifting hierarchy in political exchanges from narrow regional contexts into a cross-cultural context and shows how the presentation of supposedly 'free' gifts can construct an unprecedented and skewed form of colonial disequilibrium." <sup>52</sup>

-

<sup>&</sup>lt;sup>50</sup> Underlined by the author.

Until now, the local people call the area of Bolapapu, the today's main village of Kulawi district, and its surroundings simply Kulawi. In several even recent maps of this area the main village Bolapapu is still called Kulawi. According to the locals, a village called Kulawi never existed in this region.

<sup>&</sup>lt;sup>52</sup> Underlined word is printed in italic letters in the original source.

Christianization was thus more than a pure change of religious beliefs. It was an important support of the colonial government's aim to create a state of dependence. In that case, we would be allowed to assess the means of "ethical policy", in form of expanding the systems of education or in form of introducing a "better" religion, mainly as advancement of colonial political and economic interests.

#### 3.5 Colonial changes to infrastructure of transportation

Infrastructure developments were less concerned with improvements to individual houses – except where the colonial buildings, especially in the capital Palu were concerned - but rather with creating a network of roads whose effects are documented in the *memories van overgave*. Providing access to the main agricultural areas, these roads were increasingly built or improved to ensure the smooth and fast transport of products. Road construction therefore focused on the area west of Palu, where the best *sawah* areas of the *onderafdeeling* were situated, the eastern side of the Palu River with its irrigation projects of Gumbasa, Wunu, Pandeki etc., as well as areas in the south towards the fertile Gimpu plain. Transport was also increasingly motorized.

In 1925, a horse track existed already as connection of the Kulawi valley with the Palu plain, but an upgrading as a road for car transport was slowed down by the lack of villages near by which could provide the needed amount of forced labourers (KIT 1198: 2). However, the colonial administration pushed the upgrading, as the Kulawi region was economically very isolated but important because of its big amount of *sawah* and forest products (ibd.).

The "ethical policy" becomes visible by reading Kruyt's observation concerning the officers' moral problems with the extension of infrastructure: "En het onaangenaamste voor de bestuursabtenaren is, dat zij bij de bevolking den indruk wekken, dat de menschen maar steeds de wegen moeten herstellen te gerieve van de heeren, opdat zij er met hun auto's langs kunnen snorren. "53(1929: 527).

In contrast to the Poso area, where the colonial administration had vainly attempted to launch markets (Kruyt 1926: 539), Kruyt and Adriani witnessed busy market life as early as 1897: "Lang voordat het Gouvernement in Palu kwam, had men in de streek tal van passars."<sup>54</sup> (ibd.). Under the Dutch, trade particularly focused on agricultural products and was dominated by Europeans, Chinese and Arabs (MMK 304: 70; MMK 305: 137).

A mixture of "ethical policy" thinking and strictly economic calculation as well as the different attitudes towards lowland and upland population is exemplified in the plans of the Dutch to build tracks up to the Pekawa mountain range east of Palu valley. The Dutch planned a way starting from the Palu-Bobo road 600 meters up to the west as there would be excellent places for fruit and legumes cultivation at 800 meters above sea level. After that, the track should be continued until Matantimali at an altitude of 1200 meters. Best shown is this mixture in the following two citations:

<sup>54</sup> Engl.: "Long time before the government in Palu was set up a lot of markets existed in this area."

<sup>&</sup>lt;sup>53</sup> Engl.: "And for the administrators it is most unpleasant that they evoke among the people the impression that the people have anyway to build the roads at the service of the masters for that they can go along with their cars." According to Encyclopaedie (1921, Vol. 4: 745), the colonized population was not allowed to use the roads as they would disturb traffic. Although this regulation was lifted after introducing the "ethical policy", the Dutch, so Cribb (1993: 239) kept on bans for special traditional vehicles. Regulations of that kind could not be found in the searched sources for the investigation area.

"Het z.g. Pekawa bergland is door deze weg uit zijn isolement verlost. Ik will niet bewerden dat de bergbevolking zelf hierop erg gesteld zal zijn, maar uit bestuursoogpunt is de weg van veel belang en de vlaktebevolking zal hier graag groenten, koffie en andere bergcultures beginnen."55 (KIT 1203: 8).

A part of the track should be built by the local mountain population as "hierdoor de niets-bezittende bergbevolking in de gelegenheid wird gesteld haar achterstallige belastingen (vaak 3 en meer jaren was niets betaald) in arbeid te voldoen op niet to groote afstand van hun woonplaats in een voor hen passend klimaat. "56 (ibd.).

One can resume that infrastructure of transport acted on economic interests of the colonial government, the transportation of export products. Concerning transport, "ethical policy" was mainly based on economic ulterior motives.

In the *memorie* of 1935 it is told about a horse track that existed between Bora (Sigi-Biromaru) and the "*vruchtbaare*" <sup>57</sup> Palolo valley where Chinese people planted coffee and legumes (KIT 1203: 8). Many local people have built gardens in and around the main village (ibd.). The Dutch recognized the big economic potential of that valley by expanding the *sa-wah* production. The border area to Parigi was suitable for rattan and rubber exploitation that was carried on horseback, but in 1932, forced workers were used to upgrade the track for car transport (ibd.). The Palu valley itself, the Kulawi region, Palolo valley and the westerly mountain ranges of Pekawa were thus spotted as the economically most important regions of speed-up of routes of transport.

#### 3.6 Forced labour under "ethical policy"

The colonial power would not have profited from economic gains in the investigation to the same degree without the use of forced labour on a local (*kampongdiensten*) and regional (*heerendiensten*) level and the introduction of income, market and head taxes. The tax system, which also served to discipline the native population, was initially adapted to the small degree of literacy in the region in order to be able to collect taxes as fast as possible (MMK 304: 131).

Infrastructural measures were carried out almost exclusively by drafting in forced labourers. These services could be demanded up to one month per year. *Heerendiensten* were used for road and bridge construction, *Kampongdiensten* for the maintenance of village roads and squares. The introduction of these services was justified with the disputed statement that the local population would have already carried out such services for their princes before the beginning of colonization and were hence used to it.<sup>58</sup>

\_

<sup>&</sup>lt;sup>55</sup> Engl.: "The so-called Pekawa upland is by this way engrossed of its isolation. I do not want to argue that the mountain population is very pleased with that but from the point of view of the administration the way is of big importance, and the population of the plain shall eagerly commence with the cultivation of legumes, coffee and other upland products."

<sup>&</sup>lt;sup>56</sup> Engl.: " to give through this an occasion to the nothing owning mountain population to pay their outstanding taxes (almost three years and more nothing has been paid) with labour that is not too far away from their place of residence and in a suitable climate."

Engl.: "fertile".

The Japanese also used forced labour during their short rule on the archipelago to exploit the Mica mines in the south of the investigation area from 1942 onwards. Apart from mining, which was of little importance at the time of the Dutch colonial government – only individual geological investigations were carried out - the Japanese also intervened in agriculture by putting an end to the crop rotation that was introduced by the Dutch. Land use in this region therefore changed three times in the spate of few decades. Apart from that, the Japanese forced the cultivation of cotton for their textile industry. "The Kulawi Valley slopes were so thoroughly

#### 4. Conclusion

In the region of Central Sulawesi examined here, the Dutch colonial power extensively influenced the traditional society and economic structures. The dimensions of this colonial intervention are particularly striking when considering the relatively short phase of direct administrative actions (1905-1942).

Whilst the "Leiden orientalists", the academic circle from Leiden in the Netherlands that promoted ethical values in colonial policy, no doubt meant well, the implementation of the ethical policy was unsuccessful. This was due to the local executive that was charged with managing the colony. The authors of the *memories van overgave* often describe – between the lines – the interventions to cultural landscape carried out under their rule as ethically motivated. Facts apparent in their descriptions however point another way, which is the effective exploitation of export goods and the safeguard of the continued existence of the colony by means of appropriate administration. The "ethical" policy described above must thus be seen in large sections as a camouflage for a *"non-imperialistic image"* (Kuitenbrouwer 1981: 18), which the Netherlands intended to present to their European opponents as example of a morally strong colonial power.

In the study area the "ethical policy" must be regarded as a failure with respect to its original targets. A general Volksverheffing did not take place at all. There was no construction of schools for the whole society. Even the possibility for descendants of the local elite to attend school was qualified, since the colonial rulers intended to extend their power whilst giving as little in return as possible.

Changes in agricultural production were governed by world trade, which had influenced Central Sulawesi since the conquest of the Dutch. New transportation facilities were closely linked to economic needs, like roads to export crop cultivation areas. However, the need of sufficient subsistence production was recognised by the Dutch administrators. Thus, the agrarian exploitation in this area was limited by concerns about the people's consumption. No large-scale plantation systems or forced cultivation (*cultuurstelsel*) were introduced, and thus, in contrast to Java or even Sumatra and Borneo agricultural economy was quite negligibly changed under the Dutch rule.

Concerning migration, the Dutch began local and inter-island resettlements that were continued after Indonesia's independence by the post-colonial governments. The driving force there was — and is until today — an easier governing of the people. Tax collection or supply of forced labourers for roads or irrigation systems should be facilitated. The valleys should be cultivated more intensive with wet rice and coconut trees. That the colonial administrators did not resettle the people from the mountains to the plain in that big dimension is maybe due to the "ethical policy" of that time as some authors indicated. Therefore, the colonial rulers did

not act as a stabilising force in the study area but confused the local population through a range of new influences. Only their own colonial system was stabilised.<sup>59</sup>

However, as far as the sources reveal, there were at any time no attempts of the Dutch to change the cultural landscape of the investigation area completely and without any respect towards the local population. There may be two reasons for this. First, one might assume that the impacts on the region would have been much worse, seen from the perspective of the local population, without this new colonial policy that accompanied the start of the  $20^{th}$  century. Second, the Dutch needed the benevolence of the local principals to rule this part of the colony as easy as possible. For the second reason, the mission, in this case the Salvation Army, played a major role by preparing the ground for the Dutch administration, not at last the facilitation of the resettlements from the hardly accessible mountainous areas.

The results presented here are based to a large degree on the *memories van overgave*. Although numerous insights into the development of Central Sulawesi under Dutch rule can be gained by a detailed analysis of these sources, they must be treated with caution. The *memories* were subjected to censorship by the colonial ministry and other authorities in the Netherlands, and it was down to the respective authors to decide which aspects to include in the documents. It seems very likely that numerous effects of the colonial presence in Central Sulawesi were not entered on purpose. Based on this analysis, information from *oral history*, as used by Aragon (1996a) for her research on the colonial rule of the Japanese in the Tobaku region of Central Sulawesi, will be a next step to receive a more complex image of the colonial development of the cultural landscape of this region. This will also help to clarify the factors and processes that influenced post-colonial development of Western Sulawesi and determine today's land use patterns, especially with regard to (de-) stabilisation of the rain forest margins of neighbouring Lore Lindu National Park.

#### **References:**

Unpublished sources of the Algemeen Rijksarchief (Den Haag):

MMK 303 = Hengel, J. van (resident): MvO van de residentie Manado (1910), 78 p.

MMK 304 = Logeman, F. H. W. J. R. (resident): MvO van de residentie Manado (1922), 182 p. + append.

MMK 305 = Tideman, J. (resident): MvO van de residentie Manado (1926), 198 p. + append.

MMK 308 = Rhiin, M. van (resident): MvO van de residentie Manado (1941), 288 p.

KIT 1198 = Voorn, M. C. (gezaghebber): Aanvullende memorie inzake de onderafdeeling Paloe (1925), 25 p. + append.

KIT 1202 = Hirschmann, F. Ch. H. (mil. gezaghebber): Vervolg-memorie (op. M. Junius) inzake de afdeeling Donggala (1934), 49 p. + append.

KIT 1203 = Vorstman, J. A. (controleur): Aanvullende MvO van de onderafdeeling Paloe (1935), 39 p. + append.

KIT 1206 = Ansingh, W. (gezaghebber): Nota inzake het landschap Sigi-Dolo (1937), pp. + append.

\_

<sup>&</sup>lt;sup>59</sup> Indeed, a destabilisation of the colonial power occurred at the end of the Dutch and during the Japanese colonial rule when nationalist anti-colonial circles – especially in the centre of power, Java – articulated their demands for independence.

#### **Published literature:**

- Acciaioli, Greg (1989): Searching for good fortune. The making of a Bugis Shore community at Lake Lindu, Central Sulawesi. Canberra.
- Adriani, N. (1915): Maatschappelijke, speciaal economische verandering der bevolking van Midden-Celebes, sedert de invoering van het nederlandsch gezag aldaar. In: Tijdschrift van het Koninklijk Nederlandsch Aardrijkskundig Genootschap, tweede serie deel XXXII, pp. 457-475.
- Adriani, N. & Alb. C. Kruijt (1912-14): de bare'e-sprekende toraja's van midden-Celebes. Batavia. 3 vols.
- Altona, Hans (1890): Geschichtliche Entwicklung Niederländisch-Indiens. Braunschweig
- Anonymus (1912): Nota van toelichting over de Berglandschappen boven het Paloedal. In: Tijdschrift voor Indische Taal-, Land- en Volkenkunde (1912), pp. 1-26.
- Aragon, L. V. (1992):Divine justice: cosmology, ritual and protestant mission in Central Sulawesi, Indonesia. Urabana.
- Aragon, L. V. (1996a): "Japanese Time" and the Mica Mine: Occupation Experiences in the Central Sulawesi Highlands. In: Journal of Southeast Asian Studies, vol. 27, 1, pp. 49-63.
- Aragon, L. V. (1996b): twisting the gift: translating precolonial into colonial exchanges in Central Sulawesi, Indonesia. In: American Ethnologist, vol. 23, 1, pp. 43-60.
- Atlas van tropisch Nederland, 1938.
- Balibar, E. & I. Wallerstein (1992): Rasse, Klasse, Nation. Ambivalente Identitäten. Hamburg.
- Barlow, Colin (1989): A comparison of factors influencing agricultural development in Malaya and Indonesia, 1870-1940. In: Maddison, A. & G. Prince (eds.): Economic growth in Indonesia 1820-1940. Leiden. pp. 227-258.
- Blok, D. P. et al. (eds., 1978): Algemene Geschiedenis der Nederlande, vol. 14. Haarlem.
- Boomgard, Peter (1993): Upliftment down the drain? Effects of welfare measures in late colonial Indonesia. In: Dirkse, Jan-Paul (ed.): Development and social welfare: Indonesia's Experiences Under the New Order. Leiden, pp. 247-253.
- Boomgard, Peter et al. (1991): Population Trends 1795-1942. (=Changing Economy in Indonesia, vol. 11)
- Caldwell, Malcolm & Ernst Utrecht (1979): Indonesia. An alternative history. Sydney.
- Coté, Joost (1979): The colonization and schooling of the To Pamona of Central Sulawesi, 1894 to 1924. Melbourne.
- Coté, Joost (1996): Colonising Central Sulawesi. The 'Ethical Policy' and imperialist expansion 1890-1910. Leiden. In: Itinerario, vol. 20, 3, pp 87-107.
- Cribb, Robert (1994): Introduction. The late colonial state in Indonesia. In: Cribb, Robert (1994): The late colonial state in Indonesia: political and environmental foundations of the Netherlands Indies, 1880-1942. Leiden, pp. 1-9.
- Dahm, Bernhard (1974): Emanzipationsversuche von kolonialer Herrschaft in Südostasien. Die Philippinen und Indonesien. Ein Vergleich. Wiesbaden.
- Dahm, Bernhard (1990): Der Dekolonisationsprozeß Indonesiens. Endogene und exogene Faktoren. In: Mommsen, Wolfgang J. (ed.): Das Ende der Kolonialreiche. Dekolonisierung und die Politik der Großmächte. Frankfurt am Main. pp. 67-88.
- Doel, H. W. van den (1994): Military rule in the Netherlands Indies. In: Cribb, Robert (1994): The late colonial state in Indonesia: political and environmental foundations of the Netherlands Indies, 1880-1942. Leiden, pp. 57-78.

- Emmer, P. et al. (eds., 1988): Dokumente zur Geschichte der europäischen Expansion, 7 vols.
- Fasseur, C. (1994): Cornerstone and stumbling block. Racial classification and the late colonial state in Indonesia. In: Cribb, Robert (1994): The late colonial state in Indonesia: political and environmental foundations of the Netherlands Indies, 1880-1942. Leiden, pp. 31-56.
- Fieldhouse, D. K. (ed., 1965): Die Kolonialreiche seit dem 18. Jahrhundert. Frankfurt am Main. (=Fischer Weltgeschichte, vol. 29)
- Frank, Georg (1911): Niederländisch-Indien. Eine Finanzquelle für das Mutterland. Würzburg.
- Gretzer, W. K. G. (1939): Grundlagen und Entwicklungsrichtung der landwirtschaftlichen Erzeugung in Niederländisch-Indien. Berlin. (=Berichte über Landwirtschaft, 146. Sonderheft.)
- Grubauer, A. (1913): Unter Kopfjägern in Central-Celebes. Ethnologische Streifzüge in Südost- und Central-Celebes. Leipzig.
- Henley, David E. F. (1989): The idea of Celebes in history. Clayton, Victoria. (=Centre of Southeast Asian Studies, Working Paper Nr. 59)
- Henley, David E. F. (1996a): Carrying capacity, climatic variation and the problem of low population growth in precolonial Indonesia. Evidence from North Sulawesi. Leiden. (= Paper for the EDEN/KITLV workshop "Man and Environment in Indonesia", Leiden, 27-29 June 1996)
- Henley, David E. F. (1996b): Nationalism and regionalism in a colonial context. Minahassa in the Dutch East Indies. Leiden. (= Verhandelingen voor het Koninklijk Instituut voor Taal-, Landen Volkenkunde, vol. 168)
- Henley, David E. F. (1997): Goudkoorts: mijnbouw, gezondheid en milieu op Sulawesi (1670-1995). In: Spiegel historiael, vol. 32, issue 10-11, pp. 424-430.
- Hissink (1909): Nota van toelichting, betreffende de zelfbesturende landschappen Paloe, Dolo, Sigi en Beromaroe. In: Tijdschrift voor Indische Taal-, Land- en Volkenkunde (1912), pp. 58-129.
- Jäckel, W. (1990): Tauschhandel und Gesellschaftsform. Entwicklung des Markthandels bei den Toraja (Indonesien). Kassel. (=Urbs et Regio, vol. 55)
- Kahn, Joel S. (1981): Mercantilism and the emergence of servile labour in colonial Indonesia. In: Kahn, J. S. & J. R. Lobera (eds.): The anthropology of pre-capitalist societies. London.
- Kaudern, Walter (1925): Structures and settlements in Central Celebes. Results of the author's expedition to Celebes 1917-1920. Göteborg. (= Ethnographical studies in Celebes, vol. 1)
- Kielstra, J. C. (1922): Die niederländischen Kolonien in Süd-Ostasien im Weltverkehr. Kiel. (=Kieler Vorträge Nr. 7)
- KIPP, Rita Smith (1990): The early years of a Dutch colonial mission. The Karo field. Michigan.
- Kolff, G. H. van der (1929): European influence on native agriculture. In: Schierke, B. (ed.): The effect of western influence on native civilisations in the Malay Archipelago. Batavia. pp. 101-203.
- Koninklijk Instituut Voor De Taal-, Land En Volkenkunde Van Nederlandsch Indie (KTLVK) (1911): Regeeringsrapport over de onderafdeeling Paloe (1910). In: Adatrechtsbundel, vol. 1, Serie O, pp.130-144.
- Kotilainen, E.-M. (1992): "When the bones are left". A study of Material Culture of Central Sulawesi. Helsinki. (= Transactions of The Finnish Anthropological Society, No. 31)
- Kötter, Herbert et al. (eds., 1979): Indonesien. Geographie, Geschichte, Religion, Staat, Gesellschaft, Bildungswesen, Politik, Wirtschaft. Tübingen, Basel. (= Buchreihe Ländermonographien, vol. 11)
- Kruyt, Alb. C. (1903): Gegevens voor het bevolkingsvraagstuk van een gedeelte van Midden-Celebes. In: Tijdschrift van het Koninklijk Nederlandsch Aardrijkskundig Genootschap, tweede serie deel XX, S. 190-205.

- Kruyt, Alb. C. (1926): Pakawa, een landstreek in de onderafdeeling Paloe. In: Tijdschrift Koninklijk Nederlandsch Aardrijkskundig Genootschap, vol. 43, issue 4, pp. 526-544.
- Kruyt, Albert C. (1929): The influence of Western civilisation on the inhabitants of Poso (Central Celebes). In: Schierke, B. (ed.): The effect of western influence on native civilisations in the Malay Archipelago. Batavia.
- Kruyt, Albert C. (1935): De Bewoners van Midden-Celebes, en de culturen, die invloed op hen hebben uitgeoefend.
- Kruyt, Albert C. (1938): De West-Toradjas op Midden-Celebes. 4 vols. Amsterdam. (= Verhandelingen der Koninklijke Nederlandsche Akademie van Wetenschapen te Amsterdam, Afdeeling Letterkunde, Nieuwe Reeks, Deel XL)
- Kuitenbrouwer, Maarten (1991): The Netherlands and the rise of modern imperialism: colonies and foreign policy, 1870-1902. New York.
- Leemann, A. (1976): Bali. Auswirkungen des balinesischen Weltbildes auf verschiedene Aspekte der Kulturlandschaft und auf die Wertung des Jahresablaufes. Bern.
- Leemann, A. (1989): Internal and external factors of socio-cultural and socio-economic dynamics in Lombok (Nusa Tenggara Barat). Zürich. (=Geographisches Institut der Universität Zürich, Anthropogeographie, vol. 8)
- Leirissa, R. Z. (1996): 'Copracontracten': an indication of economic development in Minahasa. In: Lindblad, Thomas (ed .): Historical foundations of a national economy in Indonesia, 1880s-1990s. Amsterdam et al., S. 265-277.
- Lindblad, J. Th. (1995): Colonial rule and economic development: a review of the recent historiography on Indonesia. In: Jahrbuch für Wirtschaftsgeschichte, vol. 1995, 1, pp 9-22.
- Locher-Scholten, Elsbeth (1981): Ethiek in fragmenten. Vijf studies over koloniaal denken en doen van Nederlanders in de Indonesische Archipel 1877-1942. Zeist.
- Loze, Theophile H. M. (1929): De indische zelfbesturende landschappen in het nieuwe staatsbestel. 's-Gravenhage.
- Maddison, A. & G. PRINCE (ed., 1989): Economic growth in Indonesia 1820-1940.Leiden. (=Verhandelingen van het Koninklijk Instituut voor Taal-, Land- en Volkenkunde, vol. 137).
- Metzner, Joachim (1981): Palu (Sulawesi):Problematik der Landnutzung in einem klimatischen Trockental am Äquator. In: Erdkunde, vol. 35, pp. 42-54.
- Pamei, Jore (1997): Perang Bulu Momi: Perlawangan Towoalangi Raja Kulawi Terhadap Belanda. Paper presented at a seminar on the war at Mount Momi at the 8<sup>th</sup> of Novemer 1997, Kulawi.
- Poeze, H. A. & P. Schoorl (ed.; 1991): Excursies in Celebes: een bundel bij het afscheid van dr. J. Noorduyn als directeur-secretaris van het Koninklijk Instituut voor Taal-, Land- en Volkenkunde. Leiden. (=Verhandelingen van het Koninklijk Instituut voor Taal-, Land- en Volkenkunde, vol. 147)
- Prince, Gé H. A. (1995): Dutch Policy in Colonial Indonesia 1900-1942. In: Jahrbuch für Wirtschaftsgeschichte, vol. 1995, issue 1, pp. 23-44.
- Prince, Gé H. A. (1996): Monetary policy in colonial Indonesia and the position of the Java bank. In: Lindblad, Thomas (ed.): Historical foundations of a national economy in Indonesia, 1880s-1990s. Amsterdam et al., pp. 55-70.
- Ricklefs, M. C. (1981): A history of modern Indonesia: c. 1300 to the present. London.
- Rössler, Martin (1997): Der Lohn der Mühe: Kulturelle Dimensionen von 'Wert' und 'Arbeit' im Kontext ökonomischer Transformation in Süd-Sulawesi, Indonesien. Münster.
- Schrauwers, Albert (1999): "It's not Economical": The Market Roots of a Moral Economy in Highland Sulawesi. In: LI, T. M. (ed.): Transforming the Indonesian Uplands: Marginality, Power and Production. Amsterdam, pp. 105-129.

- Sieber, E. (1949): Kolonialgeschichte der Neuzeit. Die Epochen der europäischen Ausbreitung über die Erde. Bern.
- Spit, Henricus J. (1911): De indische zelfbesturende landschappen. Hun mate van zelfstandigheid. 's-Gravenhage.
- Suryo, Djoko, (1987): Social and economic life in rural Semarang under colonial rule in the later 19<sup>th</sup> century. Clayton.
- Tarnutzer (1995): Kota Denpasar: The making of a Balinese colonial town. In: Werlen, B. & S. Wälty (ed): Kulturen und Raum Theoretsche Ansätze und empirische Kulturforschung in Indonesien. Zürich, pp. 247-266.
- Thee Kian Wie (1989): The development of Sumatra, 1820-1940. In: Maddison, A. & G. Prince (ed.): Economic growth in Indonesia 1820-1940. Leiden, pp. 133-158.
- Tonelli, Lisa (1992): Case study of changing land use in the middle hills of Lombok, Central Sulawesi. Halifax.
- Valentyn [Valentijn], Francois (1724-1726): Oud en Nieuwe Oost-Indiën, Vervattende een Naaukerige en uitvoerige Verhandelinge van Nederlands Mogentheyd in die Gewesten, benevens eene wydlustige Beschryvinge der Moluccos, Ambonia, Banda, Timor, en Solor, Java, en alle de Eylanden onder de zelve Landbestieringen behoorende; het Comptoir op Suratte, en de Levens der Groote Mogols..., Dordrecht, Amsteram. 5 vols.
- Van Niel, Robert (1991): A perception of a perception of a perception: Multatuli's view of Java in the 1850s. In: Canadian Journal of Netherlandic Studies, vol. 12, pp. 21-29.
- Vroklage, B. A. G. (1936): Borneo, Celebes und Molukken. Münster/Westfalen. (=Die sozialen Verhältnisse Indonesiens. Eine kulturgeschichtliche Untersuchung, vol. 1).
- Weber, Robert (2000): Die Kolonialzeit im heutigen Indonesien und ihre Auswirkungen auf Bevölkerung und Kulturlandschaft in Zentral-Sulawesi. Göttingen. [=unpublished diploma thesis].
- Wedema, Steven (1998): "Ethiek" und Macht: die niederländisch-indische Kolonialverwaltung und Indonesiens Emanzipationsbestrebungen 1901-1927.
- Wichmann, A. (1890): Bericht über eine im Jahre 1888-89 im Auftrage der Niederländischen Geogr. Gesellschaft ausgeführten Reise nach dem Indischen Archipel. In: Tijdschrift Koninklijk Nederlandsch Aardrijkskundig Genootschap, vol. 7, pp. 907-994.

#### **Coordinates of the authors:**

Dipl.-Geogr. Robert Weber

Department of Geography

Division of Cultural and Social Geography

University of Göttingen

Germany

Currently working within STORMA sub-project A1 "Regional Analysis of Cultural Landscape and its Processes of Change"

Phone: +49-551-398082 Fax: +49-551-3912140 Email: rweber@gwdg.de

Dr. Heiko Faust and Professor Werner Kreisel Department of Geography Division of Cultural and Social Geography University of Göttingen Germany Supervisors of STORMA sub-project A1 "Regional Analysis of Cultural Landscape and its Processes of Change"
Email: <a href="mailto:hfaust@gedg.de">hfaust@gedg.de</a>
 wkreise@gwdg.de