

N

Hak Cipta Dilindungi Undang-Undang

Dilarang mengutip sebagian atau seluruh karya tulis ini tanpa mencantumkan dan menyebutkan sumber:

Hak cipta milik IPB (Institut Pertanian Bogor)

<u>o</u>

Pengutipan hanya untuk kepentingan pendidikan, penelitian, penulisan karya ilmiah, penyusunan laporan, penulisan kritik atau tinjauan suatu masalah.

b. Pengutipan tidak merugikan kepentingan yang wajar IPB



THE GRADUATE SCHOOL **BOGOR AGRICULTURAL UNIVERSITY** BOGOR 2016

INDAH WAHYUNI

DISTRIBUTION OF INVASIVE PLANT SPECIES AND RECOMMENDATION FOR MANAGEMENT ACTIONS AT BUKIT DUABELAS, JAMBI, SUMATRA



Bogor Agricultu

- 2. Dilarang mengumumkan dan memperbanyak sebagian atau seluruh karya tulis ini dalam bentuk apapun tanpa izin IPB
 - b. Pengutipan tidak merugikan kepentingan yang wajar IPB.
- a. Pengutipan hanya untuk kepentingan pendidikan, penelitian, penulisan karya ilmiah, penyusunan laporan, penulisan kritik atau tinjauan suatu masalah.
- 1. Dilarang mengutip sebagian atau seluruh karya tulis ini tanpa mencantumkan dan menyebutkan sumber:





Hak Cipta Dilindungi Undang-Undang

(C) Hak cipta milik IPB (Institut Pertanian Bogor)

Bogor Agricultural



STATEMENT OF RESEARCH ORIGINALITY AND INFORMATION SOURCE

This is to verify that my thesis entitled: Distribution of Invasive Plant Species and Recommendation for Management Actions at Bukit Duabelas, Jambi, Sumatra is my own work and has never been submitted to any institution before. All the incorporated data and information are valid and stated clearly in the text and listed in the references.

Bogor, April 2016

Indah Wahyuni NIM G353120051

(C) Hak cipta milik IPB (Institut Pertanian Bogor)

Bogor Agricultural

Dilarang mengumumkan dan memperbanyak sebagian atau seluruh karya tulis ini dalam bentuk apapun tanpa izin IPB 0 . Pengutipan tidak merugikan kepentingan yang wajar IPB Dilarang mengutip sebagian atau seluruh karya tulis ini tanpa mencantumkan dan menyebutkan sumber:

Hak Cipta Dilindungi Undang-Undang

Pengutipan hanya untuk kepentingan pendidikan, penelitian, penulisan karya ilmiah, penyusunan laporan, penulisan kritik atau tinjauan suatu masalah.

N

<u>o</u>



mengutip

Q

SUMMARY

Hak INDAH WAHYUNI. Distribution of Invasive Plant Species and Recommendation o for Management Actions at Bukit Duabelas, Jambi, Sumatra. Supervised by SULISTIJORINI and SOEKISMAN TJITROSOEDIRDJO.

Dilindung Bukit Duabelas National Park (BDNP) is one of the remaining lowland rainforest in Jambi Province (Sumatra, Indonesia). The surrounding areas up to the national park borders has already been converted into jungle rubber agroforest and rubber and oil palm plantations that might lead to an increased spread of invasive plant species (IPS). The invasive plant has been reported able to alter the species richness, diversity, and composition in a habitat (Alvarez & Cushman 2002). Here, we listed IPS in Bukit Duabelas; determined their distribution in each ecosystem type (forest, jungle rubber, rubber and oil palm plantation); and prioritized the IPS for management program.

Vegetation surveys were carried out at each permanent plots (50 m \times 50 m) of the EFForTS project (Ecological and Socioeconomic Functions of Tropical Lowland Rainforest Transformation Systems). Two replicate plots were selected for each land use system resulting in a total of eight plots. Investigation and sample collection were conducted inside the plots and the surrounding area of each ecosystem plots. Spatial distribution pattern was carried out by creating vegetation profile diagram horizontally on the plots. Scoring system of risk analysis was also conducted based on the protocol of risk management of IPS (Tjitrosoedirdjo et.al. 2013).

Atotal of 76 IPS were identified at Bukit Duabelas and the surrounding area which belongs to 64 genera and 30 families. The richest family is Poaceae (15 sp.), followed by Asteraceae (11 sp.), and Euphorbiaceae (5 sp.). Oil palm plantation has the highest number of IPS compare against jungle rubber. We found strong influence of light and air temperature on the IPS distribution. The IPS invasion was higher in open areas i.e. oil palm and rubber plantation than in the shaded systems jungle rubber and forest. The IPS were not found in the forest plots. The forest condition might not be suitable for IPS establishment due to high canopy cover creating a low of light penetration and air temperature.

Dicranopteris linearis and Clidemia hirta were found to be the most widely distributed invasive species. These species were found dominating the three ecosystem (jungle rubber, oil palm and rubber plantation). The distribution pattern of *D. linearis* was clumped at the open canopy as a huge colony. While *C. hirta* was the shade intolerant species that spread randomly as a small to huge colony. The spread of these species must be prevented due to its high risk of invasion inside BDNP region. The spread of IPS is facilitated by forest disturbance such as illegal logging and land use change. Therefore, illegal loging must be prevented and reforestation of disturbed areas of the national park is must be promoted.

Keywords: Invasive Plant Species (IPS), distribution, Bukit Duabelas National Park, Clidemia hirta, Dicranopteris linearis

Pengutipan hanya untuk kepentingan pendidikan, penelitian, penulisan karya ilmiah, penyusunan laporan, penulisan kritik atau tinjauan suatu masalah.

sebagian atau seluruh karya tulis ini tanpa mencantumkan dan menyebutkan sumber

Undang-Undang



<u>o</u>

RINGKASAN

INDAH WAHYUNI. Distribusi Jenis Tumbuhan Invasif dan Rekomendasi Pengelolaannya di Bukit Duabelas, Jambi, Sumatra. Dibimbing oleh SULISTIJORINI dan SOEKISMAN TJITROSOEDIRDJO.

Taman Nasional Bukit Duabelas (TNBD) tergolong ke dalam tipe ekosistem hutan hujan dataran rendah. Wilayah di sekitar batas kawasan TNBD telah mengalami konversi fungsi lahan menjadi hutan agroforestri karet, perkebunan karet, dan kelapa sawit. Dampak penyebaran tumbuhan invasif telah dilaporkan dapat mengubah kekayaan, diversitas, dan komposisi jenis di suatu habitat (Alvarez & Cushman 2002). Penelitian ini bertujuan membuat daftar jenis tumbuhan invasif di Bukit Duabelas dan sekitarnya; mengetahui distribusi jenis tumbuhan invasif pada empat tipe ekosistem yang berbeda (hutan karet, kebun karet, dan kelapa sawit); dan membuat prioritas pengelolaan jenis tumbuhan invasif.

Survey vegetasi dilakukan di plot permanen 50 m \times 50 m proyek EFForTS (*Ecological and Socioeconomic Functions of Tropical Lowland Rainforest Transformation Systems*). Survey vegetasi ini dilakukan di empat tipe ekosistem dengan dua kali ulangan pada setiap ekosistem (total delapan plot). Eksplorasi dan pengambilan sampel jenis tumbuhan invasif juga dilakukan di dalam plot dan di sepanjang tepi jalan sekitar area yang mewakili setiap tipe ekosistem. Pola distribusi jenis tumbuhan invasif pada setiap plot dikaji dengan membuat diagram profil vegetasi secara horizontal. Selain itu, analisis resiko jenis tumbuhan invasif dengan sistem skor dilakukan berdasarkan protokol pengelolaan resiko jenis tumbuhan invasif (Tjitrosoedirdjo *et.al.* 2013).

Sebanyak 76 jenis tumbuhan invasif meliputi 64 marga dan 30 suku telah ditemukan di Bukit Duabelas dan sekitarnya. Poaceae (15 jenis) merupakan suku dengan jumlah jenis terbanyak, diikuti oleh Asteraceae (11 jenis), dan Euphorbiaceae (5 jenis). Kebun karet dan kelapa sawit memiliki jumlah jenis lebih banyak dibandingkan dengan hutan karet. Pada penelitian ini, distribusi jenis tumbuhan invasif sangat dipengaruhi cahaya dan suhu udara. Penyebaran jenis tumbuhan invasif cenderung tinggi di habitat terbuka seperti kebun karet dan kelapa sawit dibandingkan di habitat ternaungi seperti hutan karet dan hutan TNBD. Bahkan tidak ditemukan jenis tumbuhan invasif di hutan. Kondisi hutan dengan penutupan kanopi tinggi mungkin tidak sesuai bagi mapannya tumbuhan invasif karena rendahnya cahaya yang masuk dan suhu udara di bawah pohon menjadi rendah.

Dicranopteris linearis dan Clidemia hirta ditemukan mendominasi di tiga ekosistem dengan tingkat resiko tinggi. D.linearis banyak ditemukan mengelompok di habitat terbuka. Sedangkan C. hirta merupakan jenis tidak tahan naungan yang menyebar secara acak. Penyebaran kedua jenis tumbuhan ini harus di cegah karena ancaman invasinya yang tinggi di TNBD. Penyebaran jenis tumbuhan invasif dipacu apabila terjadi kerusakan hutan seperti adanya penebangan liar dan alih fungsi lahan. Oleh karena itu integritas hutan harus dijaga, penebangan liar harus dicegah, dan reforestasi wilayah taman nasional yang rusak sangat direkomendasikan untuk mencegah masuk dan mapannya jenis tumbuhan invasif ke ekosistem hutan.

Pengutipan hanya untuk kepentingan pendidikan, penelitian, penulisan karya ilmiah, penyusunan laporan, penulisan kritik atau tinjauan suatu masalah.

Dilarang mengutip sebagian atau seluruh karya tulis ini tanpa mencantumkan dan menyebutkan sumber:

Hak Cipta Dilindungi Undang-Undang



1. Dilarang mengutip sebagian atau seluruh karya tulis ini tanpa mencantumkan dan menyebutkan sumber: a. Pengutipan hanya untuk kepentingan pendidikan, penelitian, penulisan karya ilmiah, penyusunan laporan, penulisan kritik atau tinjauan suatu masalah. Kata kunci: jenis tumbuhan invasif, distribusi, Taman Nasional Bukit Duabelas, Clidemia hirta, Dicranopteris linearis Hak Cipta Dilindungi Undang-Undang Hak cipta milik IPB (Institut Pertanian Bogor)

Bogor Agricultural

2. Dilarang mengumumkan dan memperbanyak sebagian atau seluruh karya tulis ini dalam bentuk apapun tanpa izin IPB b. Pengutipan tidak merugikan kepentingan yang wajar IPB.



<u>o</u> Pengutipan hanya untuk kepentingan pendidikan, penelitian, penulisan karya ilmiah, penyusunan laporan, penulisan kritik atau tinjauan suatu masalah.

Dilarang mengutip sebagian atau seluruh karya tulis ini tanpa mencantumkan dan menyebutkan sumber:

Hak Cipta Dilindungi Undang-Undang



Hak cipta milik IPB (Institut Pertanian Bogor)

Copyright©2016, Bogor Agricultural University Copyrights are protected by law

- 1. It is prohibited to cite all parts of this thesis without referring to and mentioning the source
 - *a.* Citation only permitted for the sake of education, research, scientific
 - writing, critical writing or reviewing scientific problems. Ο
 - b. Citation does not inflict the name and honor of Bogor Agricultural University.
- 2. It is prohibited to republish and reproduce all part of this thesis without the written permission from Bogor Agriculture University.

- 2. Dilarang mengumumkan dan memperbanyak sebagian atau seluruh karya tulis ini dalam bentuk apapun tanpa izin IPB
 - b. Pengutipan tidak merugikan kepentingan yang wajar IPB.
- a. Pengutipan hanya untuk kepentingan pendidikan, penelitian, penulisan karya ilmiah, penyusunan laporan, penulisan kritik atau tinjauan suatu masalah.
- 1. Dilarang mengutip sebagian atau seluruh karya tulis ini tanpa mencantumkan dan menyebutkan sumber:





Hak Cipta Dilindungi Undang-Undang

(C) Hak cipta milik IPB (Institut Pertanian Bogor)

Bogor Agricultural



Hak Cipta Dilindungi Undang-Undang

N

Dilarang mengutip sebagian atau seluruh karya tulis ini tanpa mencantumkan dan menyebutkan sumber:

Hak cipta milik IPB (Institut Pertanian Bogor)

Bogor Agricultu

Q 0 Pengutipan hanya untuk kepentingan pendidikan, penelitian, penulisan karya ilmiah, penyusunan laporan, penulisan kritik atau tinjauan suatu masalah.

. Pengutipan tidak merugikan kepentingan yang wajar IPB

Dilarang mengumumkan dan memperbanyak sebagian atau seluruh karya tulis ini dalam bentuk apapun tanpa izin IPB

DISTRIBUTION OF INVASIVE PLANT SPECIES AND RECOMMENDATION FOR MANAGEMENT ACTIONS AT BUKIT DUABELAS, JAMBI, SUMATRA

INDAH WAHYUNI

A Thesis Submitted to fulfill one of the requirements for Master Degree in Biology at Study Program of Plant Biology,

The Graduate School, Bogor Agricultural University

THEB GRADUATE SCHOOL BOGOR AGRICULTURAL UNIVERSITY BOGOR 2016

SOG OF	NSTITION CONTRACTOR				
 Hak Cipta Dilindungi Undang-Undang 1. Dilarang mengutip sebagian atau seluruh karya tulis ini tanpa mencantumkan dan menyebutkan sumber: a. Pengutipan hanya untuk kepentingan pendidikan, penelitian, penulisan karya ilmiah, penyusunan laporan, penulisan kritik atau tinjauan suatu masalah. b. Pengutipan tidak merugikan kepentingan yang wajar IPB. 2. Dilarang mengumumkan dan memperbanyak sebagian atau seluruh karya tulis ini dalam bentuk apapun tanpa izin IPB. 	Externa	C Hak cipta milik IPB (Institut Pertatian Bogor) Bogor Agricultural	iner: Dr Sr	i Sudarmiyati	Tjitrosoedirdjo

MSc





Dilarang mengumumkan dan memperbanyak sebagian atau seluruh karya tulis ini dalam bentuk apapun tanpa izin IPB Pengutipan tidak merugikan kepentingan yang wajar IPB Dilarang mengutip sebagian atau seluruh karya tulis ini tanpa mencantumkan dan menyebutkan sumber:

Pengutipan hanya untuk kepentingan pendidikan, penelitian, penulisan karya ilmiah, penyusunan laporan, penulisan kritik atau tinjauan suatu masalah.

Ы

σQ

- 2. Dilarang mengumumkan dan memperbanyak sebagian atau seluruh karya tulis ini dalam bentuk apapun tanpa izin IPB
 - b. Pengutipan tidak merugikan kepentingan yang wajar IPB.
- a. Pengutipan hanya untuk kepentingan pendidikan, penelitian, penulisan karya ilmiah, penyusunan laporan, penulisan kritik atau tinjauan suatu masalah.
- 1. Dilarang mengutip sebagian atau seluruh karya tulis ini tanpa mencantumkan dan menyebutkan sumber:





Hak Cipta Dilindungi Undang-Undang

(C) Hak cipta milik IPB (Institut Pertanian Bogor)

Bogor Agricultural



ρQ

ACKNOWLEDGEMENTS

The great gratitude to Allah *subhanahu wa ta'ala* for making it happens. The author realized that this thesis were blessed at every step of the way with an openness and a willingness on the part of many individuals and institutions to help. I am grateful to them all.

I would like to express my gratitude to my supervisors Dr. Sulistijorini, M.Si. and Dr. Soekisman Tjitrosoedirdjo, M.Sc. for their valuable advices and critical correction in completing this thesis. I am grateful to Dr. Sri Sudarmiyati Tjitrosoedirdjo, Prof. Holger Kreft, and Dr. Katja Rembold for giving important suggestions and critical corrections on the manuscript. Mr. Setiabudi, S.Hut, B.Sc.For. is gratefully acknowledged for introducing and guiding me to the vegetation mapping method and for his support and helpful comments on the thesis.

I would like to acknowledge Prof. Dr. Bambang Purwantara, The Director of SEAMEO BIOTROP (2009-2014); Dr. Ir. Irdika Mansur, The Deputy Director for Rescources Management who became a director since 2015; and Dr. Jesus C. Fernandez, The Deputy Director for Program and Marketing, for granting me permission during my study; Dr. Ir. Dahrul Syah, M.Sc.Agr. the Dean of Post Graduate School, Bogor Agricultural University; Dr. Ir. Miftahudin, M.Si., the Head of Study Program of Plant Biology for their support during this study.

I also very grateful to Prof. Holger Kreft, Dr. Katja Rembold, Dr. Ana Meijide, and Ms. Miki Nomura for sharing their microclimate data. I deeply thank to Saiful Bachri, S.Si., Defra Nurdiansyah, S.Hut., and Anton Radiansyah, S.Hut. for their assistance in collecting the data during work in Bukit Duabelas, Jambi, Sumatra. I also thanks to all my friends at the Plant Biology Study Program 2012 and 2013 for sharing and their support.

I also wish to express the appreciation to CRC 990-EFForTS project (ABS Fund) for funding the research opportunity through Dr. Sri Sudarmiyati Tjitrosoedirdjo, M.Sc., and Jambi University for the facilities and helping the issue permit to work at Bukit Duabelas National Park.

My very special thank go to my parents, brother, and sister for their spirit, patience, and moral support on my studies.

Bogor, April 2016

Indah Wahyuni

Pengutipan hanya untuk kepentingan pendidikan, penelitian, penulisan karya ilmiah, penyusunan laporan, penulisan kritik atau tinjauan suatu masalah.

Dilarang mengutip sebagian atau seluruh karya tulis ini tanpa mencantumkan dan menyebutkan sumber:

Hak Cipta Dilindungi Undang-Undang

Bogor Agricultura

- 2. Dilarang mengumumkan dan memperbanyak sebagian atau seluruh karya tulis ini dalam bentuk apapun tanpa izin IPB
 - b. Pengutipan tidak merugikan kepentingan yang wajar IPB.
- a. Pengutipan hanya untuk kepentingan pendidikan, penelitian, penulisan karya ilmiah, penyusunan laporan, penulisan kritik atau tinjauan suatu masalah.
- 1. Dilarang mengutip sebagian atau seluruh karya tulis ini tanpa mencantumkan dan menyebutkan sumber:





Hak Cipta Dilindungi Undang-Undang

(C) Hak cipta milik IPB (Institut Pertanian Bogor)

Bogor Agricultural



TABLE OF CONTENTS

LIST OF TABLES	viii
LIST OF FIGURES	ix
LIST OF APENDICES	Х
INTRODUCTION	1
Background	1
Objectives	2
LITERATURE REVIEW	3
Convention Biological Diversity	3
Invasive Plant Species Definition	3
Process of Biological Invasion	3
The Successful Invasion	4
The Impact of Invasion	5
Deforestation and Forest Degradation	5
Risk Management of IPS	6
METHODOLOGY	8
Study Site	8
The materials and Methods	8
	8
Spatial Distribution Patterns – the abundance and presence of IPS	9
Investigation and Collection of IPS Spatial Distribution Patterns – the abundance and presence of IPS Risk Assessment of IPS Environmental Data	10
	11
Data Analysis	11
RESULTS AND DISCUSSIONS	12
Results	12
Inventory of IPS at Bukit Duabelas and the Vicinity	12
The Origin of The IPS	13
Diversity and Distribution Pattern of IPS within the Ecosystem	13
Risk Analysis of IPS using Scoring Systems	18
Discussions	23
Inventory of IPS at Bukit Duabelas and the Surrounding Area	23
Distribution Pattern of IPS within the Ecosystem	23
Recommendation of IPS Management in Bukit Duabelas and the	25
Surrounding Area	25
CONCLUSIONS	27
REFERENCES	28
CURRICULUM VITAE	47
Agricultura	

a. Pengutipan hanya untuk kepentingan pendidikan, penelitian, penulisan karya ilmiah, penyusunan laporan, penulisan kritik atau tinjauan suatu masalah.

1. Dilarang mengutip sebagian atau seluruh karya tulis ini tanpa mencantumkan dan menyebutkan sumber:

Hak Cipta Dilindungi Undang-Undang



LIST OF TABLES

Ηα	1	Matrix of comparison between the comparative risk and feasibility of	
) ਖ		containment for weed management action	11
Cipta	2	The environmental data of the four ecosystem type (forest, jungle rubber,	
ä		rubber, and oil palm plantation) at Bukit Duabelas	11
Dili	3	Plant life form of invasive plants at Bukit Duabelas and surrounding area	13
bui	4	The average of species number of invasive plant per plot (50 m \times 50 m)	
un		and total coverage (%) of IPS per plot at the four ecosystem type at Bukit	
gil		Duabelas, Jambi	14
Jnc	5	The coverage of IPS at the four ecosystem plots: lowland forest (BF),	
dang		jungle rubber (BJ), rubber plantation (BR), and oil palm plantation (BO)	16
-91	6	Important value index of IPS at Bukit Duabelas plots	17
Un	7	Scoring of risk analyis and feasibility of containment of the IPS at Bukit	
da		Duabelas with the questions on risk analysis: invasiveness (Inv.), impact	
рŋ		(Imp.), potential distribution (PD); and feaseability of containment:	
		control cost (CC), current distribution (CD), and persistency (P)	18
	8	The level of risk analysis (RA), feasibility of containment (FC), and	
		recommendation for management of IPS	20
	9	The coverage of each vegetation type in Bukit Duabelas	22

nstitut Pertanian Bogor)

Bogor Agricultural

a. Pengutipan hanya untuk kepentingan pendidikan, penelitian, penulisan karya ilmiah, penyusunan laporan, penulisan kritik atau tinjauan suatu masalah.

1. Dilarang mengutip sebagian atau seluruh karya tulis ini tanpa mencantumkan dan menyebutkan sumber:

2. Dilarang mengumumkan dan memperbanyak sebagian atau seluruh karya tulis ini dalam bentuk apapun tanpa izin IPB b. Pengutipan tidak merugikan kepentingan yang wajar IPB.



LIST OF FIGURES

1	The locations of invasive plants investigation and sample collection at	
	Bukit Duabelas plots: forest (a), jungle rubber (b), rubber plantation (c),	
	oil palm plantation (d)	9
2	The number of IPS at Bukit Duabelas, Jambi, Sumatra	12
3	The origin of IPS found at Bukit Duabelas and the surrounding area	13
4	The number of IPS on each ecosystem type: forest (BF), jungle rubber (BJ),	
	rubber plantation (BR), and oil palm plantation (BO)	14
5	IPS community comparing within the ecosystems in Bukit Duabelas	
	defined in a cluster analysis based on IVI which were the summed up of	
	the presence and the abundance of IPS	14
6	The relation of the number and coverage of IPS to the environmental	
	factors: air temperature (AT), air humidity (AH), soil temperature (ST),	
	soil moisture (SM), and canopy openness (CO)	15

留場時間は認識はWilk IPB (Institut Pertanian Bogor)

Bogor Agricultural

2. Dilarang mengumumkan dan memperbanyak sebagian atau seluruh karya tulis ini dalam bentuk apapun tanpa izin IPB b. Pengutipan tidak merugikan kepentingan yang wajar IPB.

1. Dilarang mengutip sebagian atau seluruh karya tulis ini tanpa mencantumkan dan menyebutkan sumber:

Hak Cipta Dilindungi Undang-Undang

a. Pengutipan hanya untuk kepentingan pendiaikan, penelitian, penulisan karya ilmiah, penyusunan laporan, penulisan kritik atau tinjauan suatu masalah.



LIST OF APENDICES

I	1	The research plot locations at Bukit Duabelas National Park and the	
5		surrounding area	35
	2	The questionnaire of the scoring system based on Tjitrosoedirdjo	
2		(2013)	36
<u>.</u>	3	The distribution pattern of IPS at jungle rubber plots	43
ind	4	The distribution pattern of IPS at rubber plantation plots	43
an	5	The distribution pattern of IPS at oil palm plantation plots	44
<u>0</u> .	6	The vegetation map of BDNP and the surrounding area	45
n			

Undang-Undang

Hak cipta milik IPB (Institut Pertanian Bogor)

1. Dilarang mengutip sebagian atau seluruh karya tulis ini tanpa mencantumkan dan menyebutkan sumber:

b. Pengutipan tidak merugikan kepentingan yang wajar IPB. a. Pengutipan hanya untuk kepentingan pendiaikan, penelitian, penulisan karya ilmiah, penyusunan laporan, penulisan kritik atau tinjauan suatu masalah.

2. Dilarang mengumumkan dan memperbanyak sebagian atau seluruh karya tulis ini dalam bentuk apapun tanpa izin IPB

Bogor Agricultural



INTRODUCTION

Background

Invasive alien species are plants, animals, pathogens and other organisms that are non-native to an ecosystem, and which may cause economic or environmental harm or adversely affect human health (CBD 2000). In general, Invasive plants species (IPS) are defined as plant species that live outside their natural habitat, able to dominate the vegetation in the new habitat because it has no natural enemies and impact negatively on local species, habitat and human interests (Wijanarko 2001; Radosevich *et al.* 2007). In particular, they impact adversely upon biodiversity, including decline or elimination of native species, and the disruption of local ecosystems and ecosystem functions. Thus, article 8(h) of the Biodiversity Convention asks for measures "to prevent the introduction of, control or eradicate those alien species which threaten ecosystems, habitats, or species" (CBD 2000).

Indonesia is one of the world biodiversity hotspots and are known as megabiodiversity country. According Ihalainen (2007), Indonesia's forests represent ten percent of the world's tropical forests. The introduced invasive plant species are threat to Indonesian biodiversity. Invasive plants respond readily to human-induced changes in the environment such as disturbance but also may initiate environmental change through their dominance on the landscape. Disturbances in the ecosystem provide an opportunity for the expansion of IPS (Raghubanshi & Tripathi 2009). Excessive plantation development is one of the main factors causing disturbances in the ecosystem.

In Indonesia, the construction of large-scale plantations has occurred in the Sumatran forest. Sumatran forest belonging to the type of lowland rain forest ecosystem has undergone a conversion of land use system into intensive agriculture and monoculture forestry, i.e. rubber and oil palm plantations, as well as acacia forest industry. Approximately 12.5 million hectares or 49% of the total area of forest in Sumatra disappeared within a period of a quarter century (1985-2009) (WWF 2010). It creates the alteration of ecosystem function. Jambi province is the third largest of forest loss occurred in Sumatra with 13.4% of the total area of forest loss over period of 1985 – 2009 (WWF 2010). The land use changes may facilitate the introduction and establishment of invasive plants. According to Sanderson *et al.* (2012), exploitation of resources will enhance the development of plant species which potentially invasive.

The plant species that become potentially invasive and have a serious threat should always be monitored. The development of post-border risk management of invasive plant species can be used to rank the invasiveness level of plant species that already exist in Indonesia. It will help in prioritizing them for control programs (Virtue 2008). Therefore, prevention, control, eradication and knowledge on IPS distribution in Indonesia are needed to reduce the impact caused by invasive plants.

Dilarang mengutip sebagian atau seluruh karya tulis ini tanpa mencantumkan dan menyebutkan sumber:

Hak Cipta Dilindungi Undang-Undang



<u>o</u>

Objectives

Invasive plant species respond positively to environmental disturbance either natural or anthropogenic disturbance. The availability of light and exposed Hak Cipta Dilindungi Undang-Undang soil facilitated the establishment of IPS. The aims of this study are:

- 1. To compile a list of IPS in Bukit Duabelas National Park and the surrounding areas.
- 2. To determine the distribution of IPS in each ecosystem types: forest, jungle rubber, rubber plantation, oil palm plantation.
- 3. To prioritize the management of IPS based on risk management.

Hak cipta milik IPB (Institut Pertanian Bogor)

Bogor Agricultu

N Dilarang mengumumkan dan memperbanyak sebagian atau seluruh karya tulis ini dalam bentuk apapun tanpa izin IPB b. Pengutipan tidak merugikan kepentingan yang wajar IPB

. Pengutipan hanya untuk kepentingan pendidikan, penelitian, penulisan karya ilmiah, penyusunan laporan, penulisan kritik atau tinjauan suatu masalah.

mengutip sebagian atau seluruh karya tulis ini tanpa mencantumkan dan menyebutkan sumber:



ρQ

LITERATURE REVIEW

Convention on Biological Diversity

Convention on biological diversity (CBD) has been ratified by 130 countries in the world in 1992. The CBD is an international legal effort to conserve biodiversity. Indonesia is one of mega biodiversity country who signed the CBD on 5 June 1992. Then it was ratified through the Law No. 5, 1994 on the Ratification of the UN Convention on Biodiversity Conservation (Wijanarko 2001). Directly, this international law is associated with the invasive species risk which specified in the Article 8 (h): each country should prevent the introduction of, control or eradicate the alien species which threaten ecosystems, habitats or species (Andow 2005). The lack of scientific certainty should not be used as a barrier to against the invasive species in minimizing the biological diversity loss. In this case, the CBD has a strong principle to restrict and regulate invasive species.

Invasive Plant Species Definition

There were several definition of IPS. FE. Clements on his paper of "Research Methods in Ecology" in 1905, stated that invasion was the movement of plants from an area of a certain character into one of different character, and finally colonized an area a few decades later. Then, Braun-Blanquet used the term of invasive plants to the plants that could colonize new unoccupied land (Alpert et.al. 2000). The invasive plants could be native and non-native plants species. The IPS are able to dominate and damage the native / natural ecosystem and cause the extinction of local species (Wijanarko 2001). In the Convention Biological Diversity (CBD) at the 1992 Earth Summit in Rio de Janeiro, world leaders agreed on a comprehensive strategy for "sustainable development" including to restrict and regulate the invasive alien plant species. Based on CBD, the definition of invasive alien species are plants, animals, pathogens and other organisms that are non-native to an ecosystem, and which may cause economic or environmental harm or adversely affect human health (CBD 2000). In conclusion, IPS are defined as plant species that live outside its natural habitat, able to dominate the vegetation in a new habitat because it has no natural enemies, and has negative impact to local species, habitat, as well as human interests (Wijanarko 2001; Radosevich et.al. 2007). It is realized that IPS are became a major threat of the environmental integrity.

Process of Biological Invasion

The successful invasions are rare event, only about 10% species were able to invade a new area (Booth *et.al.* 2010). A plant species must go through barriers to become successful invasions, i.e. large-scale geographical barriers and survival barriers (NISC 2006). However, the small proportion of successful invasion may cause some negative impacts on population, community, and ecosystems. This invasion has occurred due to the combination of several factors and mechanisms. Catford *et.al.* (2009) has identified six phases that lead to successful invasion:

Dilarang mengumumkan dan memperbanyak sebagian atau seluruh karya tulis ini dalam bentuk apapun tanpa izin IPB Pengutipan tidak merugikan kepentingan yang wajar IPB

Pengutipan hanya untuk kepentingan pendidikan, penelitian, penulisan karya ilmiah, penyusunan laporan, penulisan kritik atau tinjauan suatu masalah.

Dilarang mengutip sebagian atau seluruh karya tulis ini tanpa mencantumkan dan menyebutkan sumber

milik

┓

Hak Cipta Dilindungi Undang-Undang



Hak Cipta mengutip se

Dilindungı

Undang-Undang

<u>o</u>

transport, introduction, colonization, naturalization, spread, and impact. Each phase can only be achieved after overcoming an earlier phase. (1). Tranport is a phase where plants or plants propagule were moved / transferred into a new location. (2). Introduction is the arrival of plants or plants propagule to a new area. Generally, transport and introduction phase were facilitated by human. For instance, a plant was transported and introduced through globalization and modernization such as trade, travel and tourism, humanitarian aid, international military operations, as well as ease the entry and exit of agricultural commodities (Mathew 2004). (3). Colonization is a phase in which the plant is able to survive in a new habitat, at least plants has been successfully produced one generation. After successfully colonizing a new habitat, plants can enter through the naturalization stage. (4). Naturalization means that plants are able to survive and reproduce themselves without human cultivated, enabling pioneer population to be self-sustaining. (5). The next phase is spread in which plant is able to disperse its propagules and populations into outside of area where they first introduced. In this stage, plants invade other locations with similar environment or even different environment condition. (6). If those five phases were passed by the plants, then they pottentially has negative impact on other species ecologically and economically. Then Catford et.al. (2009) also described that those succesfull of invasion process were driven by many factors such as propagule pressure, biotic characteristics, abiotic characteristics, with the additional influence of human.

The Successful Invasion

The success of a plant species to invade a new area is very small, as stated before only about 10% (Booth 2010). Many factors are bringing the failure to some species in invading an area: (1) the unfavorable abiotic condition (the species cannot survive); (2) the non-native species is less competitive than the native or local species; (3) the presence of natural enemies like herbivore and disease; (4) the absence of pollinators or disseminator agent; and (5) the species population has low density therefore difficult to mate. Although the opportunity of plant species to be invasive is very few (10%), it should be alerted due to its large impact on population, community, or ecosystem. These plants are species which can grow in a new habitat and become naturalized, grow prolifically, and as a result become invasive in a new habitat (Booth 2010). A number of studies assumes that invasive plants has a steady characteristics, so it is successful to occupy a new habitat. The characteristics are (1) it has a high dispersal rate, has modified reproductive morphology which make it easier to spread; (2) it has high fecundity; (3) it has high growth rate; (4) reproduce vegetatively if it has long-lived; (5) it has high tolerance to several physical condition such as temperature, humidity, and soil type (van der Velde et.al. 2006).

Moser *et.al.* (2009) revealed that disturbance, ability to compete, resources availability, and propagule pressure were four important factors which influence the successfulness of species invasion. In short, an invasion was the result of interaction between conformity habitat and propagule pressure (Rejmànek *et.al.* 2005). A habitat should be less invasible when it is populated by the high competitive plants. Nevertheless, changes or environmental stress may affect the invasion level of a species. The existence of environmental stress can disrupt the balance of competition between non-native species and native species.

Pengutipan hanya untuk kepentingan pendidikan, penelitian, penulisan karya ilmiah, penyusunan laporan, penulisan kritik atau tinjauan suatu masalah.

sebagian atau seluruh karya tulis ini tanpa mencantumkan dan menyebutkan sumber

istitut

υ



Q

Environmental stress is a condition that can limit metabolism, for example a high temperature or toxins. The non-native plants could be more effective and efficient in absorbing the resources, therefore the native plants will lose competition (Alpert *et.al.* 2000).

The Impact of Invasion

Biological invasion of invasive plants has been recognized threatening biodiversity and altering ecosystems. IPS has been reported able to alter the species richness, diversity, and composition in a habitat (Alvarez & Cushman 2002). Based on Radosevich *et.al.* (2007), there are several ecological impact of invasive plants including biodiversity reduction; some local insects, birds, and other living organism loss their habitat; loss of food sources; changes in fire frequency and intensity; and the disruption to the association of plants and animals, such as pollination and seed dispersal.

Lately, the introduction of invasive plant outside its natural habitat increased sharply, either intentionally or unintentionally. The IPS has interfered several national park in Indonesia. *Acacia nilotica* reported disrupted the ecosytems of Baluran National Park (Setiabudi *et.al.* 2013). *A. nilotica* have been introduced to Baluran National Park in 1969, which was intended as firebreaks. The problem arise when *A. nilotica* dominated grazing area of herbivores (banteng, deer, and buffalo) in savannas. Another invasive plants i.e. water hyacinth (*Eichornia crassipes*), Ki rinyuh (*Chromolaena odorata*), and Jarong (*Stachitarpeta urticaefolia*) were reported threatening the endemic flora. In Indonesia, Water Hyacinth leads to the disrupted water transportation and causing sedimentation in the river, because the roots bind the mud around it. The presence of Ki rinyuh is a potential forest fire hazard in dry season (Wijanarko 2001). In the Mount Gede Pangrango National Park it was reported that there were two important IPS, namely *Chimonobambusa quadrangualris* and *Cestrum aurantiacum* (Tjitrosoedirdjo *et.al.* 2014).

Deforestation and Forest Degradation

Over the last 30 years, Indonesia dramatically planted crops production increasingly on the area that was previously natural forests. Deforestation in Indonesia was usually followed by plantation establishment. Forest conversion leads to the declining of biodiversity. The dominancy of homogenous plant and high intensity of human activity will limit the dynamics of biological life (USDA, NRCS 1999). Habitat fragmentation may cause the genetic isolation of plants and animals, so it would reduce genetic diversity.

In addition, disturbances in an ecosystem also provide opportunities for invasive species introduction (Raghubanshi & Tripathi 2009). The disturbed area serves sufficient resources for invasive plants. The response of invasive plant species and native plant species differ against the interference. Some invasive plants have a higher ability to colonize disturbed habitats (Obiri 2011). Herbs often emerge as pioneer of the disturbed forest. Their seeds are spread by wind or carried by animals. According to Campbell (1999), if the disturbed area are not interfered by human activities, the pioneer herbs will be replaced by woody shrubs, and finally

Pengutipan hanya untuk kepentingan pendidikan, penelitian, penulisan karya ilmiah, penyusunan laporan, penulisan kritik atau tinjauan suatu masalah.

mengutip sebagian atau seluruh karya tulis ini tanpa mencantumkan dan menyebutkan sumber:

Hak Cipta Dilindungi Undang-Undang



mengutip

Dilindungi

Undang-Undang

Ω.

forest trees replaced most of the shrubs. Some pioneer herbs are weedy species. These species have a good survival ability, occupying the areas that recently disturbed before the competition stabilized the ecosystem.

Hak Cipta The human activities in Jambi reduced natural forest and established rubber and oil palm plantation. Rasnovi (2006) considered that in the period of 1993 to 2002, the land conversion was more into oil palm plantation. Rubber agroforestry in Sumatra is a continuation of slash and burn shifting cultivation system. Their seeds were planted together with crops and rice in the first year of the system. In the monoculture system either rubber or oil palm plantation, the land was planted with only one species. Generally, rubber agroforestry will be left unattended by the farmers if it was not productive anymore, then the land will turn into shrubs vegetation. Rubber plantation has the higher organic matter compared with oil palm plantation. It is due to oil palm plantation contribute the organic material less and its soil become poor of nutrition. However invasive plants still interfere the system because of wide the planting distance, hence exposing a considerable soil surface.

Risk Management of IPS

Risk is defined as a chance or likelihood ocuring of events upon objectives. In conjunction with invasion, the risk may be defined to its final objective of establishment or negative impact to the environmental invaded. If the final objective is "establishment" then the effort must be directed toward preventing the establishment. However, if the final objective is negative impact, even if the invasive species did establish but did not have negative impact it did not have a risk. Generally it was accepted that the final objective is "establishment", so IPS should not establish (Tjitrosoedirdjo et.al. 2013). Indonesia categorizes IPS into (1) IPS that already exist in the country and (2) IPS (not entered yet into the country). The post border weed risk management system is used to prevent the spread of IPS that has been existing in the country. Whereas the pre border weed risk assessment system is mainly prepared to prevent entries of IPS into the country (Kohli et.al. 2009). The post-border weed risk management based on Tjitrosoedirdjo et.al. (2013) developed from Virtue (2008) is applied in this research to help in prioritizing IPS for control program. According to International Standard Organization (ISO), risk management is recognized as an integral part of management practices and is core to managing environmental impacts, with the main elements of identification, evaluation, and interference the risk. Different with The International Plant Protection Convention (IPPC) standard in the phytosanitary methodology, risk analysis is the integrated process, whereas risk management is equals to the action of risk intervention only.

The national park in Indonesia, Gunung Gede Pangrango National Park (GGPNP) have applied the Virtue (2008) risk management model to prioritize the invasive risk plant species (Tjitrosoedirdjo 2014). The model produces a ranking of invasive plant species by combining expert opinion, the real condition, and documented information for answering questions representing the two primary factors that is risk analysis and feasibility of containment. The system can be broadly applied to many geographic scales of land use, such as aquatic, crop, forestry, pastures, native vegetation, non-arable grazing, perennial horticulture, and urban area. This system is a tool to help in making standard, informed decision on

Pengutipan hanya untuk kepentingan pendidikan, penelitian, penulisan karya ilmiah, penyusunan laporan, penulisan kritik atau tinjauan suatu masalah.

sebagian atau seluruh karya tulis ini tanpa mencantumkan dan menyebutkan sumber



Bogor Agricultural

Hak cipta milik IPB (Institut Pertanian Bogor)

Hak Cipta Dilindungi Undang-Undang

1. Dilarang mengutip sebagian atau seluruh karya tulis ini tanpa mencantumkan dan menyebutkan sumber:

a. Pengutipan hanya untuk kepentingan pendidikan, penelitian, penulisan karya ilmiah, penyusunan laporan, penulisan kritik atau tinjauan suatu masalah.

2. Dilarang mengumumkan dan memperbanyak sebagian atau seluruh karya tulis ini dalam bentuk apapun tanpa izin IPB. b. Pengutipan tidak merugikan kepentingan yang wajar IPB.

IPS control priorities. It can then be used by the decision maker to decide the amount of time and resources devoted to protecting each land use from IPS.



Dilarang mengutip

METHODOLOGY

Study Site

Hak Cipta Dilindung The study was conducted from June 2014 to January 2015 at Bukit Duabelas National Park (BDNP) and its surrounding area, Jambi Province, Sumatra. BDNP is one of the lowland rain forest area in Jambi Province which covers an area of 60,500 hectares. BDNP possesses flat, undulating, and hill types of topography that ranges from 50 m to 438 m above sea level. This forest area is used as odyssey area by the local people "suku Anak Dalam" (Orang Rimba). The activities of Orang Rimba includes hunting, fishing, and looking for honey to meet their needs of life. The surrounding areas of BDNP are residential area and some plantations such as jungle rubber (rubber agroforestry), rubber and oil palm plantations (monoculture plantation).

The research works were conducted in four different ecosystem types, located at BDNP represented by three different villages, i.e. Dusun Baru, Lubuk Kepayang, and Pauh. The four ecosystem types are forest (BF), jungle rubber (BR), rubber plantation (BR), and oil palm plantation (BO), as shown in Figure 1. The symbols of each ecosystem were given based on the research location and the type of ecosystem that is "B" for Bukit Duabelas and the following characters are "F" (forest), "I" (jungle rubber), "R" (rubber plantation), and "O" (oil palm plantation). Vegetation surveys were carried out within the permanent plots (50 m \times 50 m) of EFForTS project (Ecological and Socioeconomic Functions of Tropical Lowland Rainforest Transformation Systems, http://www.uni-goettingen.de/crc990). Two replicate plots were selected for each ecosystem types resulting in total of eight plots (BF3, BF4, BJ4, BJ5, BR3, BR4, BO2, and BO4) were studied. The research plot locations map are shown in Appendix 1.

Materials and Methods

Investigation and Collection of IPS

ogor

Investigation and sample collection of IPS were conducted inside the plots i.e. forest, jungle rubber, rubber and oil palm plantations. The specimens that were collected covering the whole plants of grasses and small herbs, flower buds and seeds of the plants, fertile and sterile fronds of fern and some field notes on the locality information and detail of plant morphology in the field were recorded. Herbarium specimens were identified at the Herbarium BIOTROP (BIOT), and Herbarium Bogoriense (BO)-LIPI, Bogor, Indonesia. Each species was then classified into its family name, habitus types (herbs, liana, shrubs, trees), and their invasiveness status were determined according to some invasive species database, such as invasive alien plant species in Indonesia database by BIOTROP, Invasive Species Specialist Group database (ISSG database), the Global Compendium of Weeds (GCW), Hawaiian Ecosystem at Risk Project (HEAR), and some book references.

sebagian atau seluruh karya tulis ini tanpa mencantumkan dan menyebutkan sumber.

Undang-Undang

N






Figure 1 The locations of invasive plants exploration and sample collection at BDNP and the vicinity: forest (a), jungle rubber (b), rubber plantation (c), oil palm plantation (d)

Spatial Distribution Patterns – the abundance and presence of IPS

Horizontal profile diagrams for all invasive plants were created by projecting their coverage onto the floor. Each 50 m \times 50 m plot was divided into 25 subplots (10 m \times 10 m) to simplify the calculation and delineation of IPS coverage. The coverage was drawn on the graph paper with a scale of 1:100 in the field. The sketches were then scanned and digitized in the ArcView 3.3 program.

The dominance of IPS were determined by Important Value Indices (IVI), based on the frequency and coverage of IPS. To calculate the IVI, the percentage values of the relative frequency and relative dominance were summed up and calculated with the following formulas (Cox 1972).

Relative frequency = $\frac{\text{Absolute frequency of the species}}{\text{Total frequency of all species}} \times 100\%$ Relative dominance = $\frac{\text{Absolute coverage of the species}}{\text{Total coverage of all species}} \times 100\%$ IVI = relative frequency + relative dominance

a manartin saharian atau saluruh barua tulic

- Dilarang mengutip sebagian atau seluruh karya tulis ini tanpa mencantumkan dan menyebutkan sumber
- Dilarang mengumumkan dan memperbanyak sebagian atau seluruh karya tulis ini dalam bentuk apapun tanpa izin IPB 0 0 Pengutipan tidak merugikan kepentingan yang wajar IPB Pengutipan hanya untuk kepentingan pendidikan, penelitian, penulisan karya ilmiah, penyusunan laporan, penulisan kritik atau tinjauan suatu masalah.



mengutip

sebagian

atau seluruh

<u>o</u>

The cluster analysis was carried out to compare the IPS community within the ecosystem. The cluster analysis was conducted based on IVI and calculated into similarity index, which was then converted into dissimilarity index with single linkage clustering. The formulas are as follow (Mc Garigal et.al. 2000).

$$IS = \frac{2C}{A+B} ; D = 1 - IS$$

Where, IS is Similarity Index, A is total IVI of IPS in ecosystem A, B is total IVI of IPS in ecosystem B, C is the comparison of total IVI of IPS in ecosystem A and B, and D is dissimilarity index.

Hak Cipta Dilindungi Undang-Undang A matrix of D with 4×4 dimension was obtained. From D matrix, the smallest distance pairs was selected to be combined. If the distance is d $\{x,y\}$, it means that the community x and y are the most likely to be combined because they have similar composition. As the minimum distance si $d = \{x, y\}$ to the vegetation composition of x and y may be combined into a new vegetation composition, ay (x,y). After combination it is important to adjust D matrix into the following way:

- a) Select column and row related to x and y.
- b) Add row and column containing value of vegetation composition distance (x, y) the remaining vegetation composition.
- c) The distance value among community pairs (x,y) and z is determined by following formula: $d \{(x,y), z\} = \min \{d / x, z\} d (y,z)$.
- d) The sheet b and c repeated 3 times until all combined into one.

Risk Assessment of the IPS

Scoring system was used to assess the risk of IPS. The scoring system is based on the protocol of risk management of IPS by Tjitrosoedirdjo et.al. (2013) developed from Virtue (2008). The system consisting of 22 multiple choices, devided into two aections: (a) invasive plant risk, and (b) the feasibility of containment. The risk assessment was based on three components, i.e. invasiveness, impact, and its potential distribution. Greater scores were allocated to answer which indicated high degree of invasivenesss, greater the magnitude of impact and greater potential distribution. If the invasion is to be halted and its successful a high cost means feasibility is low, is so when the area invaded is wide and the control is not effective, so a higher number of feasibility indicated a low feasibility. The questionnaire of this scoring system is shown in Appendix 2.

Furthermore, the comparative invasive plant risk and the feasibility of containment scores were calculated with the following formula.

(a). The comparative invasive plant risk score

This value is calculated by adjusting the score of invasiveness, impacts, and potential distribution, then multiplying these.

Invasive plant risk = invasiveness × impacts × potential distribution

(b). (The feasibility of containment score

The value is calculated by adjusting the score of control cost, current distribution, and control persistence, then multiplying these.

Feasibility of containment = control $cost \times current distribution \times control$ persistence

Pengutipan hanya untuk kepentingan pendidikan, penelitian, penulisan karya ilmiah, penyusunan laporan, penulisan kritik atau tinjauan suatu masalah.

karya tulis ini tanpa mencantumkan dan menyebutkan sumber



mengutip

Hak Cipta Dilindungi Undang-Undang

Subsequently, management priorities determined by comparing the comparative risk and feasibility of containment to obtain the proper management of invasive plants. It is stated in the matrix is as follow in Table 1.

	unnent 101	weed manage				-
Invasive		Fe	asibility of Cor	ntainment		
Plants Risk	Negligible	Low	Medium	High	Very high	
	>113	>56	>31	>14	<14	
Negligible	LIMITED	LIMITED	LIMITED	LIMITED	MONITOR	
<14	ACTION	ACTION	ACTION	ACTION		
Low	LIMITED	LIMITED	LIMITED	MONITOR	MONITOR	
<39	ACTION	ACTION	ACTION			
Medium	MANAGE	MANAGE	MANAGE	PROTECT	CONTAIN	r
<u>•</u> <101	SITES	SITES	SITES	SITES	SPREAD	FR T
High	MANAGE	MANAGE	PROTECT	CONTAIN	DESTROY	Ц
	WEED	WEED	SITES	SPREAD	INFESTATION	ΔT
Very high	MANAGE	Protect sites	CONTAIN	DESTROY		
>192	WEED	and manage	SPREAD	INFESTATION	ERADICATE	
		weed				

 Table 1
 Matrix of comparison between the comparative risk and feasibility of containment for weed management action

Environmental Data

The environmental data were secondary data which were collected by CRC 990 EFForTS scientist member Dr. Ana Meijide for the microclimate data collection and Prof. Holger Kreft, Dr. Katja Rembold, and Ms. Miki Nomura for the canopy openness data. The microclimate data which were used were air temperature, air humidity, soil temperature, and soil moisture (Table 2).

 Table 2
 The environmental data of the four ecosystem type (forest, jungle rubber, rubber and oil palm plantation) at Bukit Duabelas

Environmental Data	Forest	Jungle Rubber	Rubber Plantation	Oil Palm Plantation
Air temperature (°C)	24.47 ^a	25.05 ^{ab}	25.58 ^b	25.44 ^b
Air humidity (°C)	91.87 ^c	87.61 ^b	82.58 ^a	83.76 ^a
Soil moisture (%)	25.00 ^a	30.39 ^{ab}	43.54 ^c	35.39 ^b
Soil temperature (%)	25.18 ^a	25.34 ^a	25.33 ^a	26.35 ^b
Canopy Openness	2.14 ^a	5.40 ^b	15.22 ^c	18.70^{d}

Notes: The data of air temperature, humidity, moisture, and soil temperature were mean of 10 replications, whereas data of canopy openness were mean of 60 replications. The value which followed by different character at the same row are significantly different at 5% significant level.

Data Analysis

One way ANOVA with LSD-test were used to identify significant differences in the number and coverage of IPS among the ecosystems type. Principal Component Analysis (PCA) was used to evaluate the correlation between the environmental factors and the richness as well as abundance of IPS on each ecosystems type. The one way ANOVA, LSD-test, and PCA were performed using XSLSTAT 2014 software (Microsoft Excel add-in). Whereas cluster analysis was calculated in Microsoft Excel 2013.

sebagian atau seluruh karya tulis ini tanpa mencantumkan dan menyebutkan sumber



RESULTS AND DISCUSSIONS

Results

G Inventory of IPS at Bukit Duabelas and the Vicinity

There are a total of 76 IPS at Bukit Duabelas plots and the surrounding area which belongs to 64 genera and 30 families. The highest number is Poaceae (15 sp.), followed by Asteraceae (11 sp.), and Euphorbiaceae (5 sp.). The remaining families consist of one to four species, as shown in Figure 2.

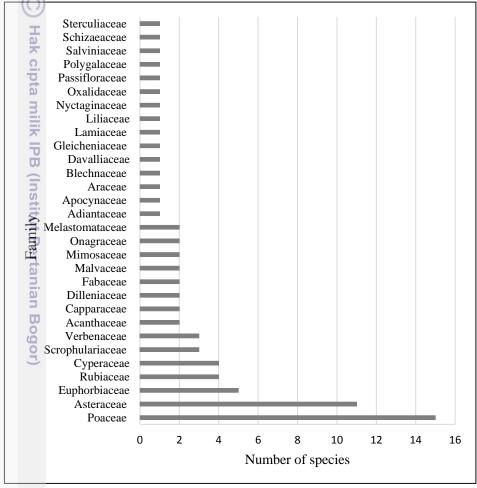


Figure 2 The number of IPS at Bukit Duabelas, Jambi, Sumatra

Nine plant life forms were recognized among the invasive plant species. These were herbs, herbaceous climbers, grasses, shrubs, climbing shrubs, ferns, climbing ferns, and aquatic herbs.

The group with the highest number of species, genera, and family was the herbs which accounted for 42.11% of all the invasive plant species growing in the study area (Table 3). These were followed by grasses (25.00%), and shrubs (18.42%). The remaining life forms; climbing shrubs, ferns, herbaceous climbers, climbing ferns, and aquatic herbs showed up as 3.95%, 3.95%, 3.95%, 1.32%, and 1.32% of the species respectively.

Pengutipan hanya untuk kepentingan pendidikan, penelitian, penulisan karya ilmiah, penyusunan laporan, penulisan kritik atau tinjauan suatu masalah.

atau seluruh karya tulis ini tanpa mencantumkan dan menyebutkan sumber

Ы

Dilarang mengutip

sebagian

Hak

Undang-Undang

Ω.



mengutip

Hak Cipta Dilindungi Undang-Undang

Ω.

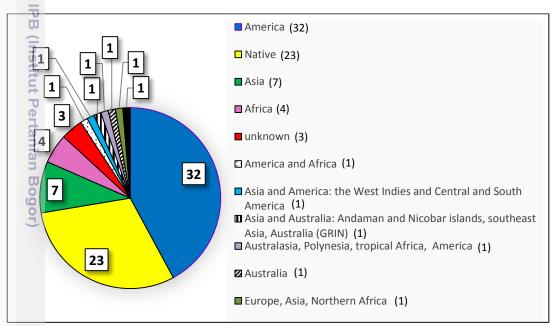
No.	Plant Group	Number of Family	Number of Genera	Number of IPS	Percentage of number of IPS (%)
1	Herbs	18	29	32	42.11
2	Grasses	2	14	19	25.00
3	Shrubs	8	13	14	18.42
4	Climbing shrubs	2	2	3	3.95
5	Ferns	3	3	3	3.95
6	Herbaceous climbers	3	3	3	3.95
7	Climbing ferns	1	1	1	1.32
8	Aquatic herbs	1	1	1	1.32

Table 3 Plant life form of invasive plants at Bukit Duabelas and surrounding area

The Origin of the IPS

Π

Twenty three species (30%) of invasive plants were recognized as native species and 53 sp. (70%) as alien species. Most of the alien species originated from America (32 sp.). Seven species came from Asia, four species came from Africa, the origin of three species were not known yet, and the rest of the species has a wide origin, as shown in Figure 3.





The plant species originating from another country could invade the study area at Bukit Duabelas and the surrounding area, as the alien plant species adapt to local settings.

Diversity and Distribution Pattern of IPS within the Ecosystem

Forty IPS were identified in jungle rubber, rubber and oil palm plantation plots. The ecosystem type with the largest species richness of IPS was oil palm plantation (28 sp.), other ecosystems with relatively large number of invasive plants were rubber plantation (27 sp.), and jungle rubber (10 sp.). However IPS were not found inside the forest plots, as shown in Figure 4. The average number of IPS at

Pengutipan hanya untuk kepentingan pendidikan, penelitian, penulisan karya ilmiah, penyusunan laporan, penulisan kritik atau tinjauan suatu masalah.

sebagian atau seluruh karya tulis ini tanpa mencantumkan dan menyebutkan sumber.

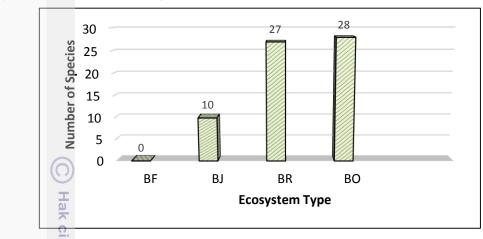


mengutip

sebagian

0

jungle rubber was lower (8.00) than rubber (19.50; P = 0.02) and oil palm plantation (21.00; P = 0.01; Table 4).



Hak Cipta Dilindungi Undang-Undang Figure 4 The number of IPS on each ecosystem type: forest (BF), jungle rubber (BJ), rubber plantation (BR), and oil palm plantation (BO)

Table 4 The average of species number of invasive plant per plot (50 m \times 50 m) and total coverage (%) of IPS per plot at the four ecosystem type at Bukit Duabelas Jambi

Data	BF (Forest)	BJ (Jungle Rubber)	BR (Rubber Plantation)	BO (Oil Palm Plantation)
The average of IPS number per plots $(50 \text{ m} \times 50 \text{ m})$	0.00 ^a	8.00 ^a	19.50 ^b	21.00 ^b

Notes: The data are mean of 2 replications. The value which followed by different character at the same row are significantly different at 5% significant level.

Cluster analysis separated the IPS community into 3 groups (Figure 5). The first, IPS communities in oil palm and rubber plantation were in one group, they were from similar community. The second community was that under jungle rubber and the last was those under forest.

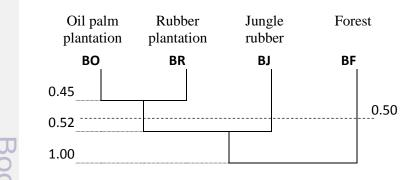


Figure 5 IPS community comparing within the ecosystems in Bukit Duabelas defined in a cluster analysis based on IVI which were the summed up of the presence and the abundance of IPS

Pengutipan hanya untuk kepentingan pendidikan, penelitian, penulisan karya ilmiah, penyusunan laporan, penulisan kritik atau tinjauan suatu masalah.

atau seluruh karya tulis ini tanpa mencantumkan dan menyebutkan sumber



mengutip

Hak Cipta Dilindungi Undang-Undang

ak cipta milik

0

Based on PCA, The number of IPS was higher in plots with high canopy openness and air temperature (Figure 6). The highest coverage of IPS was found in oil palm plantation which also had the highest canopy openness (18.70%; Table 1). Additionally, the number of IPS were increased parallel with the increasing of air temperature (Figure 6).

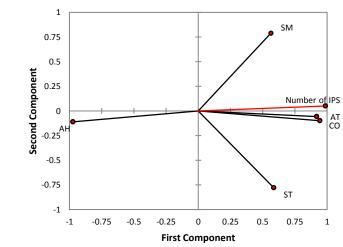


Figure 6 The relation of the number of IPS to the environmental factors: air temperature (AT), air humidity (AH), soil temperature (ST), soil moisture (SM), and canopy openness (CO)

The horizontal profile diagram resulting the mapping of IPS distribution, as shown on Appendix 3, 4, and 5 respectively. More than 30% of plot (50m x 50m) on the three ecosystems (jungle rubber, rubber plantation, and oil palm plantation) were invaded by IPS. The highest IPS infestation found in oil palm plantation with 74.02% invasive plants cover, followed by jungle rubber (45.38%), and rubber plantation (30.53%; Table 5).

According to the distribution map, the coverage of IPS were calculated as shown in Table 5. *Clidemia hirta* and *Dicranopteris linearis* were abundant at the three ecosystem type (jungle rubber, rubber and oil palm plantation). *Clidemia hirta*'s cover was high at jungle rubber and oil palm plantation plots with the total coverage of 21.73% and 40.88% respectively. However *D. linearis* was found abundant at BJ and BR plots with a total coverage of 16.33% and 12.19% respectively.

The species dominance has been analyzed based on the Important Value Indices (IVI) which were summed up from the presence (percentage values of relative frequency) and the coverage of invasive plants (relative dominance) of each species, as shown in Table 6. *Clidemia hirta* was the most dominant species among the weeds in jungle rubber with IVI of 34.23% followed by *Dicranopteris linearis* (28.84%), and *Tetracera scandens* (14.05%). *Clidemia hirta* (45.65%) was also the most dominant species in oil palm plantation followed by Asystasia gangetica subsp. Micrantha (11.65%), and *Dicranopteris linearis* (11.13%). In rubber plantation, the most dominant species was *Dicranopteris linearis* (17.32%), followed by *Scleria ciliaris* (8.10%), and *Stenochlaena palustris* (7.71%).

Pengutipan hanya untuk kepentingan pendidikan, penelitian, penulisan karya ilmiah, penyusunan laporan, penulisan kritik atau tinjauan suatu masalah.

sebagian atau seluruh karya tulis ini tanpa mencantumkan dan menyebutkan sumber.



The coverage of IPS at the four ecosystem plots: lowland forest (BF), jungle rubber (BJ), rubber plantation (BR), and oil palm plantation (BO) Table 5

	jungle rubber (BJ), rubber plantation (H	51(), und		age (%)	
No.	Species	BF	BJ	BR	BO
<u>त</u> रु 1.	Ageratum conyzoides L.	0.00	0.00	0.00	0.32
Ω 2.	Asystasia gangetica T.Anderson subsp. micrantha	0.00	0.00	0.01	6.88
Cipto 2.	(Nees) Ensermu				
□ ³ .	Axonopus compressus P.Beauv.	0.00	0.00	0.27	2.95
4.	Borreria alata DC.	0.00	0.00	0.12	0.72
<u>c</u> 5.	Borreria laevis Griseb.	0.00	0.00	0.31	0.00
6.	Breynia stipitata Müll.Arg.	0.00	0.00	0.11	0.06
	Bridelia insulana Hance	0.00	0.00	0.09	0.04
8. 9.	Centotheca lappacea Desv.	0.00	0.56	0.15	3.17
9 .	Chromolaena odorata (L.) R.M.King & H.Rob.	0.00	0.00	0.00	0.02
	Clidemia hirta D.Don	0.00	21.73	2.04	40.8
_ 11.	Cyperus difformis L.	0.00	0.00	0.00	0.00
o 12.	Cyrtococcum accrescens Stapf	0.00	0.00	0.03	0.00
13.	Cyrtococcum patens A.Camus	0.00	0.00	4.83	0.00
1 4.	Cyrtococcum trigonum A.Camus	0.00	3.69	0.00	0.00
15.	Dianella ensifolia (L.) DC.	0.00	0.00	0.03	0.00
16.	Dicranopteris linearis (Burm.f.) Underw.	0.00	16.34	12.19	6.37
17.	Fimbristylis dura (Zoll. & Moritz) Merr.	0.00	0.00	0.00	0.00
18.	Imperata cylindrica (L.) P.Beauv.	0.00	0.00	1.19	1.01
19.	Lantana camara L.	0.00	0.00	0.00	0.51
20.	Lygodium flexuosum (L.) Sw.	0.00	0.13	0.00	0.58
21.	Macaranga triloba Müll.Arg.	0.00	0.00	0.14	0.00
22.	Melastoma affine D. Don	0.00	0.12	0.21	1.83
23.	Mikania micrantha Kunth	0.00	0.00	0.00	0.67
24.	Mussaenda frondosa Blanco	0.00	0.00	0.01	0.29
25.	Oplismenus compositus (L.) P.Beauv.	0.00	0.30	0.00	0.00
26.	Ottochloa nodosa (Kunth) Dandy	0.00	0.00	0.00	1.81
27.	Paspalum conjugatum P.J.Bergius	0.00	0.00	0.04	0.00
28.	Paspalum dilatatum Poir.	0.00	0.00	0.25	0.93
29.	Pennisetum purpureum Schumach.	0.00	0.00	0.00	0.04
30.	Polygala paniculata Leconte ex Torr. & A.Gray	0.00	0.00	0.00	0.01
31.	Scleria ciliaris Nees	0.00	0.68	2.97	2.47
32.	Sporobolus diander P.Beauv.	0.00	0.00	0.00	0.19
33.	Stachytarpheta indica Vahl	0.00	0.00	0.00	0.57
34.	Stachytarpheta jamaicensis (L.) Vahl	0.00	0.00	0.00	0.58
35.	Stenochlaena palustris (Burm.) Bedd.	0.00	0.00	5.15	0.01
36.	Taenitis blechnoides (Willd.) Sw.	0.00	0.29	0.15	0.86
37.	Tetracera scandens Gilg & Werderm.	0.00	0.00	0.14	0.00
38.	Tetracera indica Merr.	0.00	1.55	0.00	0.00
39.	Uncaria cf. glabrata (Lour.) Merr.	0.00	0.00	0.07	0.12
40.	Urena lobata L. Total Coverage (%)	0.00	0.00 45.38	0.01 30.53	0.14

Note: The species with the highest coverage are highlighted in bold.

r Agricultu



Table 6 Important value index of IPS at the four ecosystem plots: lowland forest (BF), jungle rubber (BJ), rubber plantation (BR), and oil palm plantation (BO)

			IVI	[(%)	
No.	Species	BF	BJ	BR	BO
1.	Ageratum conyzoides L.	0.00	0.00	2.57	2.70
2.	Asystasia gangetica T.Anderson subsp.	0.00	0.00	2.57	11.65
	micrantha (Nees) Ensermu				
3.	Axonopus compressus P.Beauv.	0.00	0.00	5.40	7.71
4.	Borreria alata DC.	0.00	0.00	5.25	3.10
5.	Borreria laevis Griseb.	0.00	0.00	2.87	0.00
6.	Breynia stipitata Müll.Arg.	0.00	0.00	5.24	4.82
7.	Bridelia insulana Hance	0.00	0.00	2.66	2.42
8	Centotheca lappacea Desv.	0.00	6.81	5.28	7.93
9.	Chromolaena odorata (L.) R.M.King & H.Rob.	0.00	0.00	0.00	2.40
10	Clidemia hirta D.Don	0.00	34.23	7.17	45.65
1 🕟	Cyperus difformis L.	0.00	0.00	2.57	0.00
123	Cyrtococcum accrescens Stapf	0.00	0.00	2.60	0.00
13.	Cyrtococcum patens A.Camus	0.00	0.00	7.40	0.00
14.	Cyrtococcum trigonum A.Camus	0.00	9.94	0.00	0.00
15.	Dianella ensifolia (L.) DC.	0.00	0.00	5.16	0.00
16.	Dicranopteris linearis (Burm.f.) Underw.	0.00	28.84	17.32	11.13
175	Fimbristylis dura (Zoll. & Moritz) Merr.	0.00	0.00	2.57	0.00
18.	Imperata cylindrica (L.) P.Beauv.	0.00	0.00	6.32	3.39
19.	Lantana camara L.	0.00	0.00	0.00	2.89
200	Lygodium flexuosum (L.) Sw.	0.00	6.38	0.00	5.34
21	Macaranga triloba Müll.Arg.	0.00	0.00	2.71	0.00
22.	Melastoma affine D. Don	0.00	12.62	5.34	6.59
23	Mikania micrantha Kunth	0.00	0.00	0.00	3.05
24.	Mussaenda frondosa Blanco	0.00	0.00	2.58	2.67
25	Oplismenus compositus (L.) P.Beauv.	0.00	6.55	0.00	0.00
26.	Ottochloa nodosa (Kunth) Dandy	0.00	0.00	0.00	6.57
27.	Paspalum conjugatum P.J.Bergius	0.00	0.00	2.60	0.00
28.	Paspalum dilatatum Poir.	0.00	0.00	5.38	5.69
29.	Pennisetum purpureum Schumach.	0.00	0.00	0.00	2.42
30.	Polygala paniculata Leconte ex Torr. & A.Gray	0.00	0.00	0.00	2.39
31.	Scleria ciliaris Nees	0.00	13.18	8.10	7.24
32.	Sporobolus diander P.Beauv.	0.00	0.00	0.00	4.95
33.	Stachytarpheta indica Vahl	0.00	0.00	0.00	2.95
34.	Stachytarpheta jamaicensis (L.) Vahl	0.00	0.00	0.00	5.34
35.	Stenochlaena palustris (Burm.) Bedd.	0.00	0.00	7.71	2.39
36.	Taenitis blechnoides (Willd.) Sw.	0.00	12.79	5.28	5.62
37.	Tetracera scandens Gilg & Werderm.	0.00	0.00	2.71	0.00
38.	Tetracera indica Merr.	0.00	14.05	0.00	0.00
39.	Uncaria cf. glabrata (Lour.) Merr.	0.00	0.00	2.63	2.50
40.	Urena lobata L.	0.00	0.00	2.58	2.52
	Total	0.00	145.38	130.53	174.02
	The species with the highest IVI are highlighted		110.00	100.00	1, 1.02

Note: The species with the highest IVI are highlighted in bold.

Agricultu

1. Dilarang mengutip sebagian atau seluruh karya tulis ini tanpa mencantumkan dan menyebutkan sumber:

Hak Cipta Dilindungi Undang-Undang

2. Dilarang mengumumkan dan memperbanyak sebagian atau seluruh karya tulis ini dalam bentuk apapun tanpa izin IPB. a. Pengutipan hanya untuk kepentingan pendidikan, penelitian, penulisan karya ilmiah, penyusunan laporan, penulisan kritik atau tinjauan suatu masalah. b. Pengutipan tidak merugikan kepentingan yang wajar IPB.



<u>o</u>

Risk Analysis of IPS using Scoring Systems

The risk assessment of IPS at Bukit Duabelas and the surrounding area were calculated by scoring system protocol of Virtue (2008) which were developed by Hak Cipta Dilindungi Tjitrosoedirdjo et.al. (2013). The scoring system were resulting the classifications of plant risk analysis and feasibility of containment (Table 7). Therefore the recommendation for IPS management were determined based on the matrix of comparison of risk analysis and feasibility of containment (Table 8).

lungi Undang-Un	egetation map of BDNP and the surrounding f the vegetation type based on the map is sh seful to calculate the potential distribution isk assessment of plant species at Bukit Du d the feasibility of containment has various Table 8)	own in in the abelas	Table risk ana showe	9. This dysis s d that t	inform ection	nation v (Table	vas 7).
igi Undang-U	seful to calculate the potential distribution isk assessment of plant species at Bukit Dund the feasibility of containment has various	in the plas	risk ana showe	alysis s d that t	ection	(Table	7).
Undong-U	isk assessment of plant species at Bukit Dund the feasibility of containment has various	abelas	showe	d that t			
<u> </u>	nd the feasibility of containment has various				he inva		
È Ì		catego	ory fron				
Ċ`	Table 8)		-	n very h	iigh to	negligi	ble
Undana	<u>o</u> .						
dana							
na	able 7 Scoring of risk analyis and feasibil	ity of c	ontainn	nent of	the IPS	S at Bu	ıkit
	\mathbf{D} uabelas with the questions on risk	c analy:	sis: inv	asivene	ess (Inv	'.), imp	act
	(Imp.), potential distribution (PD); and	feasea	bility	of con	ntainme	ent:
	control cost (CC), current distributi			-			
		× ×	//		5	•	
	(D!-1-	A 1	(D A)	Fea	asibility	of
No.	Species	Risk Analysis (RA)			Containment (FC		
	<u> </u>	Inv.	Imp.	PD	CC	CD	F
1.	Chromolaena odorata (L.) R.M.King & H.Rob.	6.00	5.26	6.00	2.67	1.00	4.
2.	Imperata cylindrica (L.) P.Beauv.	4.00	5.26	8.00	1.33	1.25	2.
3.	Urena lobata L.	6.67	3.16	8.00	2.67	0.13	5.4
4.	Mikania micrantha Kunth	5.33	3.68	8.00	0.67	0.17	5.4
5.	Clibadium surinamense L.	6.00	2.63	8.00	3.33	1.67	7.
6. 7	Dicranopteris linearis (Burm.f.) Underw.	6.00	2.63	8.00	2.00	3.33	6.0
7. 8.	Stenochlaena palustris (Burm.) Bedd.	5.33 6.67	2.63 2.11	8.00 8.00	3.33 2.00	1.67 0.04	4.: 6.:
o. 9.	Passiflora foetida L. Lantana camara L.	5.33	3.16	8.00 6.00	2.00 0.67	0.04	4.
9. 10.	Clidemia hirta D.Don	6.00	2.11	8.00	2.00	4.25	4 6.1
11.	Pennisetum purpureum Schumach.	4.67	2.63	8.00	1.33	0.50	3.0
12.	Ageratum conyzoides L.	7.33	1.58	8.00	4.00	0.08	5.4
13.	Cyperus difformis L.	4.67	3.16	6.00	2.67	0.13	6.0
14.	Jatropha gossypiifolia L.	5.33	3.68	4.00	2.67	0.04	5.4
15.	Centrosema pubescens Benth.	6.00	1.58	8.00	1.33	0.04	5.4
16.	Tetracera indica Merr.	4.00	3.16	6.00	3.33	0.96	4.5
17.	Mimosa pigra L.	7.33	4.74	2.00	2.00	0.04	6.3
18.	Croton hirtus L'Hér.	5.33	3.16	4.00	2.67	0.04	4.5
19.	Bidens pilosa L.	5.33	1.58	8.00	2.00	0.08	5.4
20.	Asystasia gangetica T.Anderson subsp.	6.00	1.58	6.00	1.33	1.33	7.2
21	micrantha (Nees) Ensermu	C 00	1.05	0.00	0.77	1.00	
21.	Cyrtococcum patens A.Camus	6.00	1.05	8.00	0.67	1.29	4.5
22. 23.	Scleria ciliaris Nees	5.33	1.05	8.00	2.00	2.08	5.4
17	Centotheca lappacea Desv.	4.67 4.67	1.05 1.05	8.00 8.00	2.67 1.33	$\begin{array}{c} 0.96 \\ 0.08 \end{array}$	4.5 5.4
	Paspalum conjugatum P.J.Bergius Uncaria cf. glabrata (Lour.) Merr.	4.07	1.05	8.00 6.00	1.55 2.67	0.08	3.e
24.	Nephrolepis biserrata (Sw.) Schott	4.00 6.00	1.58	4.00	2.07	0.92	6.3
24. 25.		3.33	1.05	4.00 8.00	1.33	2.08	2.7
24. 25. 26.	WIMSSORNOO ITONOOSO DIADCO			0.00	1.55	00	<i></i> ,
24. 25.	Mussaenda frondosa Blanco Borreria alata DC.	6.00	0.53	8.00	1.33	0.08	0.9

. Pengutipan hanya untuk kepentingan pendidikan, penelitian, penulisan karya ilmiah, penyusunan laporan, penulisan kritik atau tinjauan suatu masalah



Table 7 Scoring of risk analyis and feasibility of containment of the IPS at Bukit Duabelas with the questions on risk analysis: invasiveness (Inv.), impact (Imp.), potential distribution (PD); and feaseability of containment: control cost (CC), current distribution (CD), and persistency (P) (continued)

		Risk	Analysis	(RA)		asibility	
No.	Species		-			ainment	
		Inv.	Imp.	PD	CC	CD	Р
30.	Melastoma affine D. Don	4.67	0.53	8.00	2.00	1.00	5.46
31.	Taenitis blechnoides (Willd.) Sw.	4.67	0.53	8.00	1.33	0.96	5.46
32.	Axonopus compressus P.Beauv.	5.33	0.53	6.00	2.00	0.96	3.64
33.	Borreria laevis Griseb.	4.00	0.53	8.00	2.00	0.08	4.55
34.	Lygodium flexuosum (L.) Sw.	4.00	1.05	4.00	2.67	0.96	4.55
35.	Ottochloa nodosa (Kunth) Dandy	2.67	1.05	6.00	0.67	0.46	1.82
36.	Stachytarpheta jamaicensis (L.) Vahl	5.33	1.58	2.00	3.33	1.75	4.55
37.	Cleome rutidosperma DC.	6.00	2.63	1.00	3.33	0.04	6.36
38.	Sphagneticola trilobata (L.) Pruski	6.00	2.63	1.00	3.33	0.04	4.55
39.	Rolandra fruticosa Kuntze	5.33	2.11	1.00	2.00	0.04	4.55
40.	Themeda arguens (L.) Hack.	5.33	2.11	1.00	2.67	0.08	8.18
41.	Panicum sarmentosum Roxb.	4.67	1.58	1.00	2.67	0.83	4.55
42.	Eimbristylis dichotoma Hook.f.	6.00	1.58	1.00	2.67	0.04	3.64
43.	Cyrtococcum accrescens Stapf	2.67	0.53	6.00	0.67	0.46	4.55
44.	Cleome viscosa L.	4.67	1.58	1.00	3.33	0.04	5.45
45.	Sonchus oleraceus L.	4.67	1.58	1.00	3.33	0.04	5.45
46.	Crassocephalum crepidioides (Benth.) S.Moore	4.67	1.58	1.00	2.67	0.04	4.55
47.	Fimbristylis dura (Zoll. & Moritz) Merr.	3.33	0.53	4.00	2.00	0.08	1.82
48.	Cyperus kyllingia Endl.	6.00	1.05	1.00	3.33	0.04	5.45
49.	Hyptis rhomboidea M.Martens & Galeotti	4.00	1.58	1.00	2.67	0.04	4.55
50.	Mimosa pudica Mill.	4.67	0.53	6.00	3.33	0.04	6.36
51.	Porophyllum ruderale (Jacq.) Cass.	4.67	1.05	1.00	2.00	0.04	2.73
52.	Hibiscus rosa-sinensis L.	4.00	1.05	1.00	2.00	0.04	2.73
53.	Mirabilis jalapa L.	4.00	1.05	1.00	2.67	0.04	4.55
54.	Ludwigia octovalvis (Jacq.) P.H.Raven	2.00	1.67	1.00	2.67	0.04	4.55
55.	Cyrtococcum trigonum A.Camus	2.67	0.53	2.00	2.00	1.25	3.64
56.	Oplismenus compositus (L.) P.Beauv.	5.33	0.53	1.00	3.33	0.17	1.82
57.	Lindernia crustacea (L.) F.Muell.	4.67	0.53	1.00	3.33	0.04	2.73
58.	Oxalis barrelieri L.	4.67	0.53	1.00	2.67	0.04	4.55
59.	Synedrella nodiflora Gaertn.	4.67	0.53	1.00	3.33	0.04	5.45
60.	Scoparia dulcis L.	3.33 3.33	0.53 1.05	1.00	2.67	0.04	4.55
61. 62.	<i>Typhonium trilobatum</i> (L.) Schott		0.53	$0.50 \\ 1.00$	2.67 3.33	0.04 0.04	5.46 2.73
63.	Torenia violacea (Azaola ex Blanco) Pennell	2.67 1.33	0.00	6.00	0.00	0.04	1.82
64.	Breynia stipitata Müll.Arg. Bridelia insulana Hance	1.33	0.00	6.00	0.00	0.08	1.82
65.	Crotalaria mucronata Desv.	2.00	0.00	0.50	2.67	0.08	1.82 3.64
		1.33			2.07	0.04	0.91
66. 67.	Dianella ensifolia (L.) DC. Ludwigia perennis Burm.f.	1.55 2.67	$\begin{array}{c} 0.00 \\ 0.00 \end{array}$	4.00 1.00	1.33	0.08	0.91
68.	Macaranga triloba Müll.Arg.	1.33	0.00	6.00	0.00	0.04	0.91
69.	Macaranga iriloba Mull.Alg. Melochia corchorifolia Wall.	1.55 2.67	0.00	1.00	0.00 2.67	0.92	0.91 3.64
69. 70.	Paspalum dilatatum Poir.	2.67	0.00	8.00	1.33	2.50	5.64 1.82
70. 71.	Polygala paniculata Leconte ex Torr. & A.Gray	2.67	0.00	2.00	1.55 2.67	2.30 0.08	1.82 3.64
71.	Salvinia molesta D.Mitch.	2.07 4.67	3.68	0.00	2.67	0.08	5.04 6.36
72. 73.	Sporobolus diander P.Beauv.	4.07	5.08 0.00	2.00	2.67	0.04	0.30 2.73
	Stachytarpheta indica Vahl	4.00	0.00	2.00	2.67	0.42	4.55
74. 75.	Ruellia tuberosa L.	4.00 2.67	0.00	0.50	2.67	0.88	4.33 5.46
75. 76.	Catharanthus roseus (L.) G.Don	3.33	0.00	0.50	2.07	0.04	3.40 4.55
70.		5.55	0.00	0.50	2.00	0.04	4.55

Hak Cipta Dilindungi Undang-Undang

Agricultural



1. Dilarang

anya anti Stepentingan gendi 1213 para 1607, Benjana Razi 2121 (2016) (2017) (2	ecies promolaena odorata (L.) M.King & H.Rob. perata cylindrica (L.) P.Beauv. rena lobata L. kania micrantha Kunth ibadium surinamense L.	Score 189.47 168.42	RA Criteria High	Score	<u>C</u> CCC	Recommendation
anya anti Stepentingan Si Di al 2017 anti 100 an	M.King & H.Rob. perata cylindrica (L.) P.Beauv. rena lobata L. kania micrantha Kunth	168.42	High			
antilizia chiba Mikali Chiba Seedd	perata cylindrica (L.) P.Beauv. eena lobata L. kania micrantha Kunth			12.12	Very high	Destroy infestation
antilizia chiba Mikali Chiba Seedd	rena lobata L. kania micrantha Kunth		*** 1		** 1 * 1	
Acoustic and a second a s	kania micrantha Kunth	1 (0 40	High	4.55	Very high	Destroy infestation
Acoustic and a second a s		168.42	High	1.82	Very high	Destroy infestation
 Landa <	Dualum surmamense L.	157.19 126.32	High High	0.61 40.40	Very high Medium	Destroy infestation Protect sites
 Landa <	cranopteris linearis (Burm.f.)	126.32	High	40.40	Medium	Protect sites
 Landa <		120.52	mgn	72,72	Wiedlum	Troteet sites
 Landa <	enochlaena palustris (Burm.)	112.28	High	25.25	High	Contain spread
 Panda Control Panda Control			8		8	T
 Landa <	ssiflora foetida L.	112.28	High	0.53	Very high	Contain spread
Dicide Cycle Control Contro	ntana camara L.	101.05	High	0.38	Very high	Contain spread
Ennit	idemia hirta D.Don	101.05	High	54.09	Medium	Protect sites
F3. ini Cyper ini Jatro Jatro Jatro Jatro Tetra Mimo Centr Mimo Croto Biden Subsp Subsp Control Subsp	nnisetum purpureum Schumach.	98.25	Medium	2.42	Very high	Contain spread
P4. Larrop Jatrop Ja	eratum conyzo <mark>ides L</mark> .	92.63	Medium	1.82	Very high	Contain spread
15. Centr Tetra 16. Tetra 17. Mencarta 18. Control 19. Control 1	perus difformis L.	88.42	Medium	2.00	Very high	Contain spread
Iton Tetra Iton Tetra Mimo Croto Biden Biden Iton Renconto Biden Subsp Iton Subsp Iton Sciento Iton Sciento Iton Cyrto Iton Sciento Iton Sciento Iton Paspa Iton Neph Iton Musso Iton Musso Iton Meda Iton Meda Iton Meda Iton Meda Iton Sciento Iton Meda Iton Meda Iton Sciento Iton <td>tropha gossypiifolia L.</td> <td>78.60</td> <td>Medium</td> <td>0.61</td> <td>Very high</td> <td>Contain spread</td>	tropha gossypiifolia L.	78.60	Medium	0.61	Very high	Contain spread
 Mima Mima Crota Biden Crota Biden Asystem Subspace Cyrta Scient Asystem Scient Cyrta Centa Scient Neph Muss. Borree Scient Scient Scient Scient Scient Scient Centa Scient Centa Centa	ntrosema pubescens Benth.	75.79	Medium	0.30	Very high	Contain spread
 Croto Biden Biden Biden Biden Biden Biden Biden Biden Subsp Subsp Sclert Sclert Cento Sclert Cento Cento Cento Sclert Borre Cottoc Stach Vahl 	tracera indica Merr.	75.79	Medium	14.52	High	Protect sites
 Biden Biden Biden Biden Asyst subsp Cyrto Scleri Can Cento Can Cento Can Cento Can Cento Can Cento Cento Cento<	mosa pigra L.	69.47	Medium	0.53	Very high	Contain spread
 Asystem Asystem subsp subsp Cyrto Scleric Scl	oton hirtus L'Hér.	67.37	Medium	0.51	Very high	Contain spread
an msubsp Than Cyrto Scient 2020. dan Paspa 2020. dan Paspa 20	dens pilosa E.	67.37	Medium	0.91	Very high	Contain spread
21. and Cyrrol 22. and Centrol 23. and Centrol 24. and Centrol 25. and Centrol 26. and Centrol 26. and Centrol 27. and Centrol 28. and Centrol 29. and Centrol<	ystasia gangetica T.Anderson	56.84	Medium	12.93	Very high	Contain spread
22.1 Centra 23.1 Centra 24.1 Centra 24.1 Paspa 25.1 Paspa 25.2 Paspa 26.2 Paspa 27.2 Pas	osp. micrantha (Nees) Ensermu patens A.Camus	50.53	Medium	3.91	Very high	Contain anread
 23.an Cento Paspa 24. menuph 25. Neph 25. Neph 26. Neph 27. Neph 28. Rorre 29. Neph <li< td=""><td>leria ciliaris Nees</td><td>50.55 44.91</td><td>Medium</td><td>22.73</td><td>High</td><td>Contain spread Protect sites</td></li<>	leria ciliaris Nees	50.55 44.91	Medium	22.73	High	Contain spread Protect sites
 Paspa <	ntotheca lappacea Desv.	39.30	Medium	11.62	Very high	Contain spread
 25. en Unca 26. Veph 27. Survey 28. Ron Tetra 28. Ron Tetra 29. Sumble Taeni 30. Borre 33. Borre 34. Lygoo 35. Ottoc 35. Stach 36. Stach 36. Vahl 	spalum conjugatum P.J.Bergius	39.30	Medium	0.61	Very high	Contain spread
26. Neph Mussi 28. Ron Tetra 29. Netra 29. Netra 29. Netra 29. Netra 29. Netra 29. Netra 29. Netra 29. Netra 29. Neph 29. Neph 29	acaria cf. glabrata (Lour.) Merr.	37.90	Low	8.89	Very high	Monitor
 27. bu Muss. 28. Kon Tetra 29. n Tetra 29. n Sumber Meda. 29. Axono 29. A	phrolepis biserrata (Sw.) Schott	37.89	Low	0.53	Very high	Monitor
 Borree Borre	ussaenda frondosa Blanco	28.07	Low	7.58	Very high	Monitor
Merda Melax Me	rreria alata DC.	25.26	Low	0.10	Very high	Monitor
\$4. Lygod \$5. Ottoc \$6. Stach Vahl Vahl	tracera scandens Gilg &	25.26	Low	23.49	High	Monitor
\$4. Lygod \$5. Ottoc \$6. Stach Vahl Vahl	erderm.				-	
\$4. Lygod \$5. Ottoc \$6. Stach Vahl Vahl	elastoma affine D. Don	19.65	Low	10.91	Very high	Monitor
\$4. Lygod \$5. Ottoc \$6. Stach Vahl Vahl	enitis blechnoi <mark>des</mark> (Willd.) Sw.	19.65	Low	6.97	Very high	Monitor
\$4. Lygod \$5. Ottoc \$6. Stach Vahl Vahl	onopus compressus P.Beauv.	16.84	Low	6.97	Very high	Monitor
\$4. Lygod \$5. Ottoc \$6. Stach Vahl Vahl	rreria laevis Griseb.	16.84	Low	0.76	Very high	Monitor
36 . Stach Vahl	godium flexuosum (L.) Sw.	16.84	Low	11.62	Very high	Monitor
36.StachWahlVahl37.Cleon38.Sphag39.Rolar	tochloa nodosa (Kunth) Dandy	16.84	Low	0.56	Very high	Monitor
Vani 27. Cleon 28. Sphag 29. Rolar	achytarpheta jamaicensis (L.)	16.84	Low	26.52	High	Monitor
38. Sphag 39. Rolar		15 70	Low	0 00	Vomuhich	Monitor
39. Rolar	eome rutidosperma DC. hagneticola trilobata (L.) Pruski	15.79 15.79	Low Low	0.88 0.63	Very high Very high	Monitor Monitor
H. Roitt	landra fruticosa Kuntze	13.79	Negligible	0.03	Very high	Monitor
40 Thom	emeda arguens (L.) Hack.	11.23	Negligible	1.82	Very high	Monitor
41. Pania	nicum sarmentosum Roxb.	11.05	Negligible	10.10	Very high	Monitor
42. Fimb	mbristylis dichotoma Hook.f.	9.47	Negligible	0.40	Very high	Monitor
43. Cvrto	prococcum accrescens Stapf	8.42	Negligible	1.39	Very high	Monitor
44. Cleon	eome viscosa L.	7.37	Negligible	0.76	Very high	Monitor
45. Sonch	nchus oleraceus L.	7.37	Negligible	0.76	Very high	Monitor
otc	0					
1 17						



46. C (1) (1) 47. F 147. F 148. C 50. M 51. P 52. H 53. M 54. L 55. C 57. L 58. O 57. L 58. O 60. S 61. T 62. T 63. B 64. B 65. C 66. D 67. L 68. M 69. M	pecies rassocephalum crepidioides Benth.) S.Moore Timbristylis dura (Zoll. & Moritz) Merr. Typerus kyllingia Endl. Typtis rhomboidea M.Martens & taleotti Timosa pudica Mill. orophyllum ruderale (Jacq.) Cass. Tibiscus rosa-sinensis L. Tirabilis jalapa L. udwigta octovalvis (Jacq.) .H.Raven Syrtococcum trigonum A.Camus plismenus compositus (L.) .Beauv. indernia crustacea (L.) F.Muell. Oxalis barrelieri L. ynedrella nodiflora Gaertn.	Score 7.37 7.02 6.32 6.32 4.91 4.91 4.21 3.33 2.81 2.81 2.46 2.46	Criteria Negligible Negligible Negligible Negligible Negligible Negligible Negligible Negligible Negligible Negligible	Score 0.51 0.30 0.76 0.51 0.88 0.23 0.51 0.51 9.09 1.01	Criteria Very high Very high	Recommendation Monitor Monitor
Q (II Q (III Q (III Q (IIII Q (IIIIIIII) Q (IIIIIIIIIIIIIII) Q (IIIIIIIIIIIIIIIIIIIIIIIIIIIIIIIIIIII	Benth.) S.Moore <i>Timbristylis dura</i> (Zoll. & Moritz) Merr. <i>Typerus kyllingia</i> Endl. <i>Typtis rhomboidea</i> M.Martens & Faleotti <i>Timosa pudica</i> Mill. <i>Torophyllum ruderale</i> (Jacq.) Cass. <i>Tibiscus rosa-sinensis</i> L. <i>Tirabitis jalapa</i> L. <i>Udwigia octovalvis</i> (Jacq.) .H.Raven <i>Tyrtococcum trigonum</i> A.Camus <i>Plismenus compositus</i> (L.) .Beauy. <i>Indernia crustacea</i> (L.) F.Muell. <i>Tyreita barrelieri</i> L.	 7.02 6.32 6.32 4.91 4.91 4.21 4.21 3.33 2.81 2.81 2.46 	Negligible Negligible Negligible Negligible Negligible Negligible Negligible Negligible	0.30 0.76 0.51 0.88 0.23 0.23 0.51 0.51 9.09	Very high Very high Very high Very high Very high Very high Very high Very high Very high	Monitor Monitor Monitor Monitor Monitor Monitor Monitor Monitor
47. F 48. C 49. H 50. M 51. P 52. H 53. M 54. L 55. C 56. O 57. L 58. O 60. S 61. T 62. T 63. B 64. B 65. C 66. D 67. L 68. M 69. M	<i>Timbristylis dura</i> (Zoll. & Moritz) Ierr. <i>Typerus kyllingia</i> Endl. <i>Typtis rhomboidea</i> M.Martens & Faleotti <i>Timosa pudica</i> Mill. <i>orophyllum ruderale</i> (Jacq.) Cass. <i>Tibiscus rosa-sinensis</i> L. <i>Tirabitis jalapa</i> L. <i>udwigia octovalvis</i> (Jacq.) .H.Raven <i>Tyrtococcum trigonum</i> A.Camus <i>plismenus compositus</i> (L.) .Beauy. <i>indernia crustacea</i> (L.) F.Muell. <i>Stalis barrelieri</i> L.	6.32 6.32 4.91 4.91 4.21 4.21 3.33 2.81 2.81 2.46	Negligible Negligible Negligible Negligible Negligible Negligible Negligible Negligible	0.76 0.51 0.88 0.23 0.23 0.51 0.51 9.09	Very high Very high Very high Very high Very high Very high Very high Very high	Monitor Monitor Monitor Monitor Monitor Monitor Monitor
48. C 49. H 69. H 51. P 52. H 53. M 54. L 55. C 56. O 57. L 58. O 59. S 60. S 61. T 62. T 63. B 64. B 65. C 66. D 67. L 68. M 69. M	Merr. Syperus kyllingia Endl. Syptis rhomboidea M.Martens & Galeotti Simosa pudica Mill. Sorophyllum ruderale (Jacq.) Cass. Sibiscus rosa-sinensis L. Sirabilis jalapa L. Udwigia octovalvis (Jacq.) .H.Raven Syrtococcum trigonum A.Camus plismenus compositus (L.) .Beauv. indernia crustacea (L.) F.Muell. Salis barrelieri L.	6.32 6.32 4.91 4.91 4.21 4.21 3.33 2.81 2.81 2.46	Negligible Negligible Negligible Negligible Negligible Negligible Negligible Negligible	0.76 0.51 0.88 0.23 0.23 0.51 0.51 9.09	Very high Very high Very high Very high Very high Very high Very high Very high	Monitor Monitor Monitor Monitor Monitor Monitor Monitor
48. C 49. H 69. H 51. P 52. H 53. M 54. L 55. C 56. O 57. L 58. O 59. S 60. S 61. T 62. T 63. B 64. B 65. C 66. D 67. L 68. M 69. M	yperus kyllingia Endl. yptis rhomboidea M.Martens & aleotti limosa pudica Mill. orophyllum ruderale (Jacq.) Cass. libiscus rosa-sinensis L. lirabilis jalapa L. udwigia octovalvis (Jacq.) .H.Raven yrtococcum trigonum A.Camus plismenus compositus (L.) .Beauv. indernia crustacea (L.) F.Muell. oxalis barrelieri L.	 6.32 4.91 4.91 4.21 4.21 3.33 2.81 2.81 2.46 	Negligible Negligible Negligible Negligible Negligible Negligible Negligible	0.51 0.88 0.23 0.23 0.51 0.51 9.09	Very high Very high Very high Very high Very high Very high	Monitor Monitor Monitor Monitor Monitor Monitor
49. H G G 50. M 51. P 52. H 53. M 54. L 55. C 56. O 57. L 58. O 60. S 61. T 62. T 63. B 64. B 65. C 66. D 67. L 68. M 69. M	yptis rhomboidea M.Martens & aleotti limosa pudica Mill. orophyllum ruderale (Jacq.) Cass. libiscus rosa-sinensis L. lirabilis jalapa L. udwigia octovalvis (Jacq.) .H.Raven Syrtococcum trigonum A.Camus plismenus compositus (L.) .Beauv. indernia crustacea (L.) F.Muell. Dalis barrelieri L.	 6.32 4.91 4.91 4.21 4.21 3.33 2.81 2.81 2.46 	Negligible Negligible Negligible Negligible Negligible Negligible Negligible	0.51 0.88 0.23 0.23 0.51 0.51 9.09	Very high Very high Very high Very high Very high Very high	Monitor Monitor Monitor Monitor Monitor Monitor
50. M. 51. P. 52. H 53. M. 54. L. 55. C. 56. O 57. L. 58. O 59. S. 60. S. 61. T. 62. T. 63. B 64. B 65. C 66. D 67. L. 68. M 69. M	Aaleotti Iimosa pudica Mill. Orophyllum ruderale (Jacq.) Cass. Iibiscus rosa-sinensis L. Iirabilis jalapa L. udwigia octovalvis (Jacq.) .H.Raven Syrtococcum trigonum A.Camus Oplismenus compositus (L.) .Beauv. indernia crustacea (L.) F.Muell. Oxalis barrelieri L.	4.91 4.91 4.21 4.21 3.33 2.81 2.81 2.46	Negligible Negligible Negligible Negligible Negligible Negligible Negligible	0.88 0.23 0.23 0.51 0.51 9.09	Very high Very high Very high Very high Very high	Monitor Monitor Monitor Monitor Monitor
50. M. 51. P. 52. H 53. M. 54. L. 55. C. 56. O 57. L. 58. O 59. S. 60. S. 61. T. 62. T. 63. B 64. B 65. C 66. D 67. L. 68. M 69. M	Iimosa pudica Mill. orophyllum ruderale (Jacq.) Cass. Iibiscus rosa-sinensis L. Iirabilis jalapa L. udwigia octovalvis (Jacq.) .H.Raven Syrtococcum trigonum A.Camus Oplismenus compositus (L.) .Beauv. indernia crustacea (L.) F.Muell. Oxalis barrelieri L.	4.91 4.21 4.21 3.33 2.81 2.81 2.46	Negligible Negligible Negligible Negligible Negligible Negligible	0.23 0.23 0.51 0.51 9.09	Very high Very high Very high Very high Very high	Monitor Monitor Monitor Monitor Monitor
51. P 52. H 53. M 54. L 55. C 56. P 57. L 58. O 57. L 60. S 61. T 62. T 63. B 64. B 65. C 66. D 67. L 68. M 69. M	orophyllum ruderale (Jacq.) Cass. libiscus rosa-sinensis L. lirabilis jalapa L. udwigia octovalvis (Jacq.) .H.Raven Syrtococcum trigonum A.Camus Pplismenus compositus (L.) .Beauv. indernia crustacea (L.) F.Muell. Dxalis barrelieri L.	4.91 4.21 4.21 3.33 2.81 2.81 2.46	Negligible Negligible Negligible Negligible Negligible Negligible	0.23 0.23 0.51 0.51 9.09	Very high Very high Very high Very high Very high	Monitor Monitor Monitor Monitor Monitor
51. P 52. H 53. M 54. L 55. C 56. P 57. L 58. O 57. L 60. S 61. T 62. T 63. B 64. B 65. C 66. D 67. L 68. M 69. M	libiscus rosa-sinensis L. lirabilis jalapa L. udwigia octovalvis (Jacq.) .H.Raven Syrtococcum trigonum A.Camus plismenus compositus (L.) .Beauv. indernia crustacea (L.) F.Muell. Dxalis barrelieri L.	4.21 4.21 3.33 2.81 2.81 2.46	Negligible Negligible Negligible Negligible Negligible	0.23 0.51 0.51 9.09	Very high Very high Very high Very high	Monitor Monitor Monitor Monitor
53. M 54. L 75. C 55. C 56. O 57. L 58. O 59. S 60. S 61. T 62. T 63. B 64. B 65. C 66. D 67. L 68. M 69. M	Iirabilis jalapa L. udwigia octovalvis (Jacq.) .H.Raven Syrtococcum trigonum A.Camus Oplismenus compositus (L.) .Beauy. indernia crustacea (L.) F.Muell. Oxalis barrelieri L.	4.21 3.33 2.81 2.81 2.46	Negligible Negligible Negligible Negligible	0.51 0.51 9.09	Very high Very high Very high	Monitor Monitor Monitor
54. Li 55. C 55. C 56. O 57. Li 58. O 59. S 60. S 61. T 62. T 63. B 64. B 65. C 66. D 67. Li 68. M 69. M	udwigia octovalvis (Jacq.) .H.Raven Syrtococcum trigonum A.Camus Delismenus compositus (L.) .Beauy. indernia crustacea (L.) F.Muell. Dxalis barrelieri L.	3.332.812.812.46	Negligible Negligible Negligible	0.51 9.09	Very high Very high	Monitor Monitor
\$5. C \$6. O \$7. Li \$57. Li \$57. Li \$57. Li \$58. O \$59. Si \$60. So \$61. T \$62. To \$63. B \$64. B \$65. C \$66. D \$67. Li \$68. M \$69. M	H.Raven Syrtococcum trigonum A.Camus Polismenus compositus (L.) Beauy. indernia crustacea (L.) F.Muell. Dxalis barrelieri L.	2.81 2.81 2.46	Negligible Negligible	9.09	Very high	Monitor
\$5. C \$6. O \$7. Li \$57. Li \$57. Li \$57. Li \$58. O \$59. Si \$60. So \$61. T \$62. To \$63. B \$64. B \$65. C \$66. D \$67. Li \$68. M \$69. M	<i>Syrtococcum trigonum</i> A.Camus <i>plismenus compositus</i> (L.) .Beauy. <i>indernia crustacea</i> (L.) F.Muell. <i>xalis barrelieri</i> L.	2.81 2.46	Negligible			
\$6. O 57. Li 58. O 59. S 60. Sa 61. T 62. Ta 63. B 64. B 65. C 66. D 67. Li 68. M 69. M	plismenus compositus (L.) .Beauv. indernia crustacea (L.) F.Muell. Ixalis barrelieri L.	2.81 2.46	Negligible			
Description P. 57. Li 58. O 59. System 60. Social 61. Type 62. Tope 63. B 64. B 65. C 66. D 67. Li 68. M 69. M	.Beauv. indernia crustacea (L.) F.Muell. Ixalis barrelieri L.	2.46		1.01	Very high	Monitor
57. L. 58. O 59. Sy 60. So 61. Ty 62. To 62. To 63. B 64. B 64. B 65. C 66. D 67. L. 68. M 69. M	indernia crustacea (L.) F.Muell. Ixalis barrelieri L.		Negligible			
 58. O 59. Sy 60. So 61. T 62. T 63. B 64. B 65. C 66. D 67. Lo 68. M 69. M 	xalis barrelieri L.		Negligible			
 59. Sy 60. So 61. Ty 62. To 63. B 64. B 65. C 66. D 67. Lo 68. Modeling 69. Modeling 		2 16		0.38	Very high	Monitor
60. So 61. T 62. To 8 63. B 64. B 65. C 66. D 67. Lo 68. M 69. M	vnødrella nodiflora Gaertn		Negligible	0.51	Very high	Monitor
 61. T 62. T 8 63. B 64. B 65. C 66. D 67. L 68. M 69. M 		2.46	Negligible	0.76	Very high	Monitor
62. T B 63. B 64. B 65. C 66. D 67. L 68. M 69. M	coparia dulcis L.	1.75	Negligible	0.51	Very high	Monitor
B 63. B 64. B 65. C 66. D 67. L 68. M 69. M	yphonium trilobatum (L.) Schott	1.75	Negligible	0.61	Very high	Monitor
 63. B 64. B 65. C 66. D 67. La 68. M 69. M 	orenia violacea (Azaola ex	1.40	Negligible	0.38	Very high	Monitor
 64. B 65. C 66. D 67. L 68. M 69. M 	lanco) Pennell	0.00		0.00	.	
65. C 66. D 67. L 68. M 69. M	reynia stipitata Müll.Arg.	0.00	Negligible	0.00	Very high	Monitor
66. D 67. La 68. M 69. M	ridelia insulana Hance	0.00	Negligible	0.00	Very high	Monitor
67. La 68. M 69. M	rotalaria mucronata Desv.	0.00	Negligible	0.40	Very high	Monitor
68. M 69. M	Dianella ensifolia (L.) DC.	0.00	Negligible	0.15	Very high	Monitor
69. M	udwigta perennis Burm.f.	0.00	Negligible	0.05	Very high	Monitor
	lacaranga triloba Müll.Arg.	0.00	Negligible	0.00	Very high	Monitor
P	Ielochia corchorifolia Wall.	0.00	Negligible	0.40	Very high	Monitor
	aspalum dilatatum Poir.	0.00	Negligible	6.06	Very high	Monitor
	olygala paniculata Leconte ex	0.00	Negligible	0.81	Very high	Monitor
	orr. & A.Gray	0.00	Maaliaih1	0.71	Var high	Manitan
	alvinia molesta D.Mitch.	0.00	Negligible	0.71 3.03	Very high	Monitor
	nonahalug digu dar DD	$\begin{array}{c} 0.00\\ 0.00\end{array}$	Negligible		Very high	Monitor
	porobolus diander P.Beauv.		Negligible	10.61 0.61	Very high Very high	Monitor Monitor
75. <i>R</i> 76. <i>C</i>	porobolus diander P.Beauv. tachytarpheta indica Vahl tuellia tuberosa L.	0.00	Negligible			

a. Pengutipan hanya untuk kepentingan pendidikan, penelitian, penulisan karya ilmiah, penyusunan laporan, penulisan kritik atau tinjauan suatu masalah.

Bogor Agricultural



Table 9The coverage of each vegetation type in Bukit Duabelas

No.	Vegetation type	Covering area (hectares)	Covering percentage (%)
1.	Cleared area	2,400	0.74
2.	Mixed Agriculture	4,170	1.29
3.	Mixed Garden	765	0.24
4.	Forest medium open canopy (40-70%)	45,474	14.03
5.	Forest rather closed canopy (>70%)	8,105	2.50
6.	Forest very open canopy (10-40%)	8,190	2.53
7.	Oil palm plantation	60,730	18.74
8.	Old secondary regrowth on swampy	3,736	1.15
9.	Old secondary regrowth /Jungle rubber	34,286	10.58
10.	Paddy field	137	0.04
11.	Rubber plantation	120,585	37.21
12.	Settlement	762	0.24
13.	Shrubs	17,385	5.36
14.	Shrubs on swampy	3,458	1.07
15.	Swamp Grasses or Fernland	904	0.28
16.	Water body	2,343	0.72
17.	Young Plantation	10,675	3.29
	Total	324,108	100.00
	ut Pertanian Bogor		

Mak Cipta Dilindungi Undang-Undang manautin saharian atau saluruh barua tulis ini tanna mencantumban dan menuebutba

Bogor Agricultural

1. Dilarang mengutip sebagian atau seluruh karya tulis ini tanpa mencantumkan dan menyebutkan sumber:

a. Pengutipan hanya untuk kepentingan pendidikan, penelitian, penulisan karya ilmiah, penyusunan laporan, penulisan kritik atau tinjauan suatu masalah. b. Pengutipan tidak merugikan kepentingan yang wajar IPB.

2. Dilarang mengumumkan dan memperbanyak sebagian atau seluruh karya tulis ini dalam bentuk apapun tanpa izin IPB



mengutip

Hak Cipta Dilindungi Undang-Undang

Q

Discussions

Inventory of IPS at Bukit Duabelas and the Surrounding area

The IPS threatens various ecosystem types in Indonesia, such as logged over forests, overgrazing pastures, aquatic ecosystems (lakes, rivers, dams, etc.), and agricultural production systems. In 2005, Tjitrosoedirdjo listed 339 alien plant species in Indonesia which potentially invasive. In this study, 76 IPS were found at the residential area and agricultural production systems i.e. jungle rubber, rubber and oil palm plantation, as well as at the surrounding area of those plantations in Bukit Duabelas, Jambi, Sumatra. Most of IPS are herbs which belongs to Poaceae family (15 species), followed by Asteraceae (11 species), and Euphorbiaceae (5 species). Germer (2003) reported that Asteraceae, Rubiaceae, and Euphorbiaceae were the richest families of weeds growing in association with oil palm plantation in West Sumatra. According to Tjitrosoedirdjo (2005), the highest record of weeds in Indonesia were found in Poaceae, followed by Asteraceae, Cyperaceae, and Euphorbiaceae.

Poaceae and Asteraceae are the highest plant families with worldwide distribution. These families have a wide range of distribution due to their rapid reproductions both generatively and vegetatively. They also establish via dorman seeds in the soil as a seed bank or via rhizomes. Some species of Poaceae family have allelopathic compound (Moreiras 2004). The IPS with allelopathic compound are more harmful to the environment, because they are able to inhibit germination and growth of other vegetation (Wentwoth 2013). Meanwhile, some IPS from the Asteraceae family have different invasivity mode. Most of their seeds has 'pappus' or other morphological adaptation for seeds dispersal by wind and water. It makes many species of the Asteraceae are distributed widely.

Plant species are differentiated into native and alien species. Native species is the one that is naturally found in a given area, with no human intervention. Meanwhile, an alien or non-native species is one which has been introduced by human action, deliberately or accidentally, into an area in which it would not occur naturally. Both native and non-native plants species can be invasive (Booth *et.al.* 2010). The IPS that has been listed at Bukit Duabelas and surroundings are originated from almost of all the continents (Europe, America, Asia, Africa, and Australia). Thirty percent of the species are native to Indonesia. Seventy percent of the species are recognized as alien plant species, but most of them (42%) are originated to America. The alien plant species originating from other ecosystem could invade the study area at Bukit Duabelas and surroundings, it showed that the alien plant species has adaptability to local settings. Disturbances in the ecosystem provide an opportunity for the expansion of IPS (Raghubanshi & Tripathi 2009).

Distribution Pattern of IPS within the Ecosystem

A total of 40 species of IPS were found in all ecosystem plots. High risk of IPS infestation found at the disturbed areas. Canopy cover was highest in forest where IPS were completely absent. Oil palm plantation (28 sp; P = 0.01) and rubber plantation (27 sp; P = 0.02) had higher number of IPS than jungle rubber (10 sp).

The cluster analysis separated the IPS community into three groups, as shown in the result (Figure 5). The first community, oil palm and rubber plantation were plantation ecosystem characterized by an extensive human interference with

Pengutipan hanya untuk kepentingan pendidikan, penelitian, penulisan karya ilmiah, penyusunan laporan, penulisan kritik atau tinjauan suatu masalah.

sebagian atau seluruh karya tulis ini tanpa mencantumkan dan menyebutkan sumber.



mengutip

sebagian

highest IPS. The second community, jungle rubber was characterized by a high density of plants and a limited for only 10 species of IPS. The third group was forest, a climax ecosystem representing a fully occupied niche, and difficult for IPS to establish.

Hak Agroforestry system of jungle rubber creates a high biodiversity of local tree Cipta species followed by the high canopy cover. This condition caused the low number of IPS presence in jungle rubber. Most of the jungle rubber vegetation are shrubs, Dilindungi trees, and climbers. Meanwhile, rubber and oil palm plantation applied monoculture systems where the crops were planted in certain distance. These systems provide a soil space for establishment of IPS. Therefore the IPS in rubber plantation almost the same with the IPS in oil palm plantation and its number of species of IPS are Undang. higher than in jungle rubber.

In this study, the number of IPS distribution are influenced by the abiotic factors i.e. canopy openness and air temperature (Figure 6). The IPS invasion was higher of open areas such as oil palm and rubber plantation than in the shaded systems jungle rubber and forest. The air temperature as a consequences of the canopy openness was higher in oil palm and rubber plantation. A more open canopy increases air temperature (Lambers et.al. 2008) that favors IPS. These results are consistent with the study of Mc Alpine et.al. (2014) which revealed a higher abundance and biomass of IPS under highlight conditions. According to study of Cole and Weltzin (2005), light limitation is the primary factor that prevent the growth of IPS seedlings. Beside light intensity, Ibañez et.al. (2009) revealed that relatively warmer areas is associated with invasive plants occurrence. Canopy cover was highest in forest where IPS were completely absent. The forest condition might not suitable for IPS establishment due to the canopy cover creates low of light penetration and air temperature. Junaedi & Dodo (2014) revealed that most of IPS cannot reach the forest interior where the forest structure is still relatively intact.

The dominant IPS which were distributed in Bukit Duabelas plots were C. hirta and D. linearis. These IPS were found in all three ecosystems area except forest. The distribution pattern of C. hirta spread randomly from small to huge colony. In the environment, this species tends to grow at open area (Gerlach 2006). C. hirta dominated areas under plantations until jungle rubber plot, but it was not found at the forest plot. It provides an indication that C. hirta is the shade intolerant plant species. The preferred habitat of C. hirta was at humid tropical lowlands (Dawson 2008). In some cases, C. hirta were introduced intentionally into Botanic Garden, such as Perediniya-Srilanka in 1894, Amani-Tanzania in 1930, and Wahiana-Hawai in 1941 (Dawson 2008). Some botanic gardens have introduced C. *hirta* due to it is economically valuable as ornamental plant. C. *hirta* is easily dispersed due to its edible fruits eaten by birds and other animals and large numbers of seeds (more than 100 seeds / fruit). In addition, the seeds are able to stay dormant for 4 years in the soil (Dawson 2008).

D. linearis is the native species. It became invasive due to the environmental changes as a result of the forest conversion into plantation establishment. This factor also reinforced by the biological characteristic of D. linearis and supported by the human activities. This species is commonly occurring on disturbed and eroded areas. It effectively build a large mats so that no seedlings of other species can establish (Farrér and Hertach 2009). They grow preferably at the wet habitat, open canopy site on low fertility soil (Russel et.al. 1998). This species was reported

atau seluruh karya tulis ini tanpa mencantumkan dan menyebutkan sumber

-Undang



Q

as an acid soil indicator (Kong 2003). The study area are covered by yellow podzolic soil, an acid soil of low fertility. The distribution pattern of *D. linearis* is clumped at the open canopy as a huge colony. However, it grew also at the jungle rubber where the canopy cover was relatively high compare to that of rubber and oil palm plantations. The condition in jungle rubber is not too shaded at the plot side border. There was a gap at the plot border and the light may penetrate the plot through side border. So that *D. linearis* able to occupy the area and became abundant at the side area of jungle rubber (Appendix 3). It also grows abundantly along roadside of the plantation gaps and along the trail leading to the forest. It was also reported as the dominant species at the Samosir Botanic Garden at North Sumatra (Hartini 2010).

In this case, the success of plant invasion is driven by the abiotic factor of receiving environment which also is dependent on propagule pressure with dispersal mediated by human and biological characteristic of invading species (Cattord et.al. 2009). This mechanism includes the interaction between abiotic factor and propagule pressure, where certain ecosystems tend to be exposed to high propagule pressure (Catford et.al. 2009). Generally, the spread of IPS in Bukit Duabelas are driven by the ecosystem disturbances, either natural or anthropogenic disturbance. Besides the plantation development, recently forest fire has occurred in Jambi, including the forest plots in Bukit Duabelas. Fires often creates a new condition for invasions windows. Based on Obiri (2011), fires drove seedling dynamics, caused seedling mortality, species loss, and germination of seed in seed bank under intense conditions. It increases opportunities for invading species. Some activities that facilitate disturbances, i.e. land use change, illegal loging, forest fire should be prevented. Therefore immediate action of reforestation of disturbed area in the national park should be taken. The IPS which establish in the plantations should also be prevented from spreading into the national park. For example, fruit of *C*. *hirta* is easily attached to human cloth, to prevent intentional introduction, the gate for people going to the forest must be kept clean of C. hirta.

Recommendation of IPS Management in Bukit Duabelas and the Surrounding Area

The risk management system recommended various action appropriate for the respective plant invaders of Bukit Duabelas. The combination of assessment of risk analysis and feasibility of containment were resulting the recommendation for management action of IPS. Based on the risk management, the priorities of IPS management were classified into (1) eradication, (2) destroy infestation, (3) contain spread, (4) protect sites, (5) protect sites and manage weed, (6) manage weed, (7) manage sites, (8) monitor, and (9) limited action respectively. Eradication is the removal of every individual of IPS from an area. Generally, eradication is followed by restoration or management community or ecosystem resulting from the removal of a target species (Gherardi & Angiolini 2004). However there are no IPS at Bukit Duabelas area were included in the priority of "eradication".

Some IPS needs immediate action to destroy infestation i.e. *C. odorata, I. cylindrica, U. lobata, and M. micrantha.* This management is aimed at reducing the IPS population significantly in an area. All of those species are not found in BDNP area. It is an opportunity to destroy the invasion when their populations are still

Pengutipan hanya untuk kepentingan pendidikan, penelitian, penulisan karya ilmiah, penyusunan laporan, penulisan kritik atau tinjauan suatu masalah.

mengutip sebagian atau seluruh karya tulis ini tanpa mencantumkan dan menyebutkan sumber.

Hak Cipta Dilindungi Undang-Undang



mengutip

<u>o</u>

small to prevent further their invasion. These IPS must be controlled seriously, no new invasion is allowed.

In the next classification, S. palustris, P. foetida, L. camara, P. purpureum, A. conyzoides, C. diformis, J. gossypfolia, C. pubescens, C. hirtus, B. pilosa, C. Hak Cipta lappacea, and P. conjugatum are the species that needs to contain its spread. The spread of these species must be prevented. Then C. surinamense, D. linearis, C. hirta, T. scandens, and S. ciliaris are the plant species that needs to prevent its Dilindungi arrival into the BDNP (protect site). It must be prevented from invading to the forest area of BDNP (protect site). For example, C. hirta and D. linearis are already form a huge population in the rubber and oil palm plantation systems, as well as along roadside in Bukit Duabelas. However, these two species are not found in BDNP forest (protect site) because they are shade intolerant species and the canopy cover in the BDNP forest plot is still relatively intact. To protect the site, for example preventing the people carrying the propagul into the BDNP.

Meanwhile 51 other IPS have low and negligible level of invasive risk. However these species need to be monitored. If the population increases they need to be managed or controlled. Most of these species commonly occupied along roadsides. Generally, those priority program is likely to be succesfull when the protected area managers, stakeholders, and goverments are aware on (a) adequate funds and the commitment to complete the control or prevention program, (b) monitoring of the population size is feasible, and (c) eradication (if any) or controlled program should be followed by the restoration of the forest (GISP 2007). Although the IPS do not enter yet into the forest BDNP (protect site), restoration in the BDNP must be promoted when the national park were experiences by natural disasters and illegal loging must be prevented.

tanian Bogor)

Bogor Agricult

Pengutipan hanya untuk kepentingan pendidikan, penelitian, penulisan karya ilmiah, penyusunan laporan, penulisan kritik atau tinjauan suatu masalah.

sebagian atau seluruh karya tulis ini tanpa mencantumkan dan menyebutkan sumber:

Undang-Undang



Hak Cipta Dilindungi Undang-Undang

<u>o</u> ō

CONCLUSIONS

Dilarang mengumumkan dan memperbanyak sebagian atau seluruh karya tulis ini dalam bentuk apapun tanpa izin IPB. . Pengutipan tidak merugikan kepentingan yang wajar IPB

Dilarang mengutip sebagian atau seluruh karya tulis ini tanpa mencantumkan dan menyebutkan sumber: Pengutipan hanya untuk kepentingan pendidikan, penelitian, penulisan karya ilmiah, penyusunan laporan, penulisan kritik atau tinjauan suatu masalah.

There are a total of 76 IPS at Bukit Duabelas plots and surrounding area which belongs to 64 genera and 30 families. High risk of IPS invasions found at the disturbed areas. Canopy cover was highest in the forest where IPS were completely absent. Oil palm plantation (28 sp) and rubber plantation (27 sp) had higher number of IPS than jungle rubber (10 sp). Canopy cover is a main factor influencing the distribution of IPS. The IPS invasions was higher in open areas such as oil palm and rubber plantation than in the shaded systems jungle rubber and forest. D. linearis and C. hirta were found to be the most widely distributed IPS. Some activities that facilitate disturbances, i.e. land use change, illegal loging, forest fire should be prevented. Immediate action of reforestation of disturbed area in the national park should be applied. The IPS which were establish in the plantations should also be prevented its spread into national park by preventing humans to carry the IPS propagule into forested area through avoiding the pathway which were invaded by invasive plants. The serious plants invader need immediate action to destroy infestation, contain its spread, protect the forest in order to prevent the IPS spread into BDNP.

ω (Institut Pertanian Bogor)

Bogor Agricultu



sebagian

atau seluruh

karya

<u>o</u>

Pengutipan hanya untuk mengutip

REFERENCES

- Hak Alpert P, Bone E, Holzapfel C. 2000. Invasiveness, invisibility and the role of environmental stress in the spread of non-native plants. Perspect Plant Ecol Cipta Evol Syst.3(1):52-66.
 - Alvarez ME, Cushman JH. 2002. Community-level consequences of a plant invasion: effects on three habitats in coastal California. Ecol Appl. 12(5):1343-1444.
 - Andow DA. 2005. Characterizing ecological risks of introductions and invasions. Di dalam: Mooney HA, Mack RN, McNeely JA, Neville LE, Schei PJ, Waage JK, editor. Invasive Alien Species: A New Synthesis. Washington (US): Island Press.
- Dilindungi Undang-Undang Booth BD, Murphy SD, Swanton CJ. 2010. Invasive Plant Ecology in Natural and Agricultural Systems. Ed ke-2. Cambridge (GB): Cambridge University Press.

CampbelINA. 1999. Biology. Ed ke-3. San Fransisco (US): Pearson Education, Inc.

- Catford JA, Jansson R, Nilsson C. 2009. Reducing redundancy in invasion ecology by integrating hypotheses into a single theoretical framework. Divers Distrib. 15:22-40.
- [CBD] Convention on Biological Diversity. 2000. Sustaining Life on Earth: How the Convention on Biological Diversity Promotes Nature and Human Wellbeing. United Kingdom (UK): The Secretariat of The Convention on Biol Divers.
- Cole PG, Weltzin JF. 2005. Light limitation creates patchy distribution of an invasive grass in eastern deciduous forests. Biol Invasions 7: 477-488.
- Cox GW 1972. Laboratory Manual of General Ecology. United States of America (USA): WM. C. Brown Company Publisher.
- Dawson W, Mndolva AS, Burslem DFRP, Hulme PE. 2008. Assessing the risk of plant invasion arising from collections in tropical botanical gardens. Biodivers Conserv. 17:1979-1995.
- Gerlach J. 2006. C. hirta (Shrub). Cambridge: The invasive Species Specialist Group (ISSG) of the IUCN Species Commission. http://www.issg.org/ database/species/ ecology.asp? si=53.
- Germer JU. 2003. Spatial undergrowth species composition in oil palm (Elaeis guineensis Jacq.) in West Sumatra [Dissertation]. Germany (DE): University of Hohenheim.
- Gheraldi F, Angiolini. 2004. Eradication and Control of Invasive Species, in biodiversity conservation and habitat management. United Kingdom (UK): the Auspices of the UNESCO, Eolss Publishers.
- [GISP] The Global Invasive Species Program. 2007. Scoping the Scale and Nature of Invasive Alien Species Threats to protected areas, impediments to IAS Management and Means to Address those Impediments [internet]. [diunduh

N Dilarang mengumumkan dan memperbanyak sebagian atau seluruh karya tulis ini dalam bentuk apapun tanpa izin IPB 0 Pengutipan tidak merugikan kepentingan yang wajar IPB

kepentingan pendidikan, penelitian, penulisan karya ilmiah, penyusunan laporan, penulisan kritik atau tinjauan suatu masalah.

tulis ini tanpa mencantumkan dan menyebutkan sumber



mengutip Hak

sebagian

atau

seluruh

karya

Cipta Dilindungi

Undang-Undang

0

2016 Januari 11]. Tersedia pada: http://www.issg.org/pdf/publications/gisp/ resources/ias_protectedareas_scoping_i.pdf.

- Hartini S. 2010. Inventarisasi flora di Kebun Raya Samosir, Sumatera Utara. *Ekologia* 10(1): 23-30.
- Ibañez I, Silander JA, Allen JM, Treanor SA. 2009. Identifying hotspots for plant invasions and forecasting focal points of further spread. J Appl Ecol. 46: 1219-1228.
- Ihalainen L. 2007. [thesis]. Improved Agroforestry System RASI I West Kalimantan, Indonesia: Biodiversity and Farmer's Perceptions. Helsinki: Department of Forest Ecology, University of Helsinki.
- Junaedi DI, Dodo. 2014. Exotic plants of Halimun Salak corridor: microenvironment, detection and risk analysis of invasive plants. *Biotropia*. 21(1): 38-47. C
- Kohli RK, Jose S, Pal Singh H, Batish DR, editor. 2009. Invasive Plants and Forest Ecosystems. United State of America (US): CRC Press.
- Mathews S. 2004. Tropical Asia Invaded: the Growing danger of Invasive Alien Species. The Global Invasive Species Program.
- Mc Alpine KG, Lamoureaux SL, Westbrooke I. 2014. Ecological impacts of ground cover weeds in New Zealand lowland forest. J Ecol 39(1): 50-60.
- McGarigal K, Cushman SA, Stafford SG. 2000. Multivariate Statistics for Wildlife **v** and Ecology Research. New York: Springer-Verlag.
- Moreiras AMS, Wiss OA, Roger MJR. 2004. Allelopathic evidence in the Poaceae. Bot Rev 69(3): 300-319.
- Moser KW, Hansen MH, Nelson MD, McWilliams WH. 2009. Relationship of invasive groundcover plant presence to evidence of disturbance in the forest
 - of the upper Midwest of the United States. Di dalam: Kohli RK, Jose S, Pal Or
 - Singh H, Batish DR, editor. Invasive Plants and Forest Ecosystems. United State of America (US): CRC Press.
- [NISC] The National Invasive Species Council. 2006. Invasive species definition clarification and guidance white paper submitted by the definitions subcommittee of the invasive species advisory committee (ISAC). [internet]. [diunduh tanggal 4 April 2016]. Tersedia pada: http:// www.invasivespecies info.gov/docs/council/isacdef.pdf.
- Obiri JF. 2011. Invasive plant species and their disaster-effects in dry tropical forests and rangelands of Kenya and Tanzania. J Disaster Risk Stud. 3(2):417-428.
- Purnomo DW. 2012. Desain koridor vegetasi untuk mendukung nilai konservasi di kawasan perkebunan kelapa sawit. J Bumi Lestari. 12(2):268-282.
- Radosevich SR, Holt JS, Ghersa CM. 2007. Ecology of Weeds and Invasive Plants: Relationship to Agriculture and Natural Resource Management. Ed ke-3. New Jersey (US): Wiley Interscience A John Willey & Sons, Inc.

Pengutipan hanya untuk kepentingan pendidikan, penelitian, penulisan karya ilmiah, penyusunan laporan, penulisan kritik atau tinjauan suatu masalah.

tulis ini tanpa mencantumkan dan menyebutkan sumber



mengutip

sebagian

atau seluruh karya

<u>o</u>

- Raghubanshi AS, Tripathi A. 2009. Effect of disturbance, habitat fragmentation and alien invasive plants on floral diversity in dry tropical forests of Vindhyan highland. Trop Ecol 50(1):57-69. Hak
 - Rasnovi S. 2006. Ekologi Regenerasi Tumbuhan Berkayu pada Sistem Agroforestri Karet. Bogor (ID): Disertasi Sekolah Pasca Sarjana IPB, Bogor.

Karet. Bogor (ID): Disertasi Sekolah Pasca Sarjana IPB, Bogor. Rejmànek M, Richardson DM, Higgins SI, Pitcairn MJ, Grotkopp E. 2005. Ecology of invasive plants: state of the art. Di dalam: Mooney HA, Mack RN, McNeely JA, Neville LE, Schei PJ, Waage JK, editor. Invasive Alien Species: A New Synthesis. Washington (US): Island Press.

- Dilindungi Undang-Undang Russel AE, Raich JW, Vitousek PM. 1998. The ecology of climbing fern Dicranopteris linearis on windward Mauna, Loa, Hawaii. J Ecol. 86: 765-779.
 - Samedan B, Juraimi AS, Abdullah SAS, Rafli Y, Rahim AA, Anwar MP. 2014. Effet of cover crops on weed community and oil palm yield. Int J Agric Biol. 16(I): 23-31.
 - Sanderson LA, McLaughlin JA, Antunes PM. 2012. The last great forest: a review of theh status of invasive species in the North American boreal forest. Forestry. 86(3):330-339.
 - Setiabudi, Tjitrosoedirdjo S, Tjitrosoedirdjo SS, Mawardi I, Bachri S. 2013. Invasion of Acacia nilotica into savannas inside Baluran National Park, East Java, Indonesia. Proceeding 24th Asian-Pacific Weed Science Society.
 - Sunaryo, Uji T, Tihurua EF. 2012. Jenis tumbuhan asing invasif yang mengancam ekosistem di taman nasional gunung gede pangrango, resort Bodogol, Jawa Barat. Berk Penel Hayati. 17(2):147-152.
 - Tjitrosoedirdjo S, Tjitrosoedirdjo SS, Setiabudi, Mawardi I, Bachri S, Wahyuni I. 2014. Risk Analysis of Alien Plant Species Invading Gunung Gede Pangrango National Park and Recommendations of Containment. Reasearch Report DIPA BIOTROP. Ministry of Education and Cuture Secretariat General of SEAMEO SEAMOLEC, South East Asian Regional Center for Tropical Biology.
 - Tjitrosoedirdjo S, Setiawati T, Susmianto A, Subyakto A, Irianto R, Witt A. 2013. Weed Risk Assesment-A Review. Proceeding 24th Asian-Pacific Weed Science Society. Page: 68-114.
 - Tjitrosoedirdjo SS. 2005. Inventory of the invasive alien plant species in Indonesia. *Biotropia.* 25:60-73.
 - Tjitrosoedirdjo SS, Tjitrosoedirdjo S, Mochtar M, Cicuzza D. 2011. Pengelolaan Gulma dalam Sistem Agroforestri Kakao di Sulawesi Tengah. Bogor (ID): **IPB** Press.
 - [USDA NRCS] United States Department of Agriculture Natural Rescources Conservation Service. 1999. Conservation Corridor Planning at Landscape Level: Managing for Wildlife Habitat [internet]. [diunduh 2013 April 11]. Tersedia pada: www.wcc.nrcs.usda.gov/watershed/products/ html.

Pengutipan hanya untuk kepentingan pendidikan, penelitian, penulisan karya ilmiah, penyusunan laporan, penulisan kritik atau tinjauan suatu masalah.

tulis ini tanpa mencantumkan dan menyebutkan sumber



- Velde GVD, Rajagopal S, Kuyper-Kollenaar M, Vaate de AB, Thieltges DW, MacIsaac HJ. 2006. Biological ivasions: concepts to understand and predict a global threat. *Ecol Stud.* 191(1):61-90.
- Virtue J. 2008. SA Weed Risk Management Guide. South Australia (SA): Department of Water Land and Biodiversity Conservation.
- Wijanarko K. 2001. Keanekaragaman Hayati dan Pengendalian Jenis Asing Invasif. Jakarta (ID): Kantor Menteri Negara Lingkungan Hidup.
- [WWF] World Wildlife Fund. 2010. Sumatra's Forests, their Wildlife and the Climate, Windows in Time: 1985, 1990, 2000 and 2009. Jakarta (ID): WWF-Indonesia.

Hak Cipta Dilindungi Undang-Undang

Dilarang mengutip sebagian atau seluruh karya tulis ini tanpa mencantumkan dan menyebutkan sumber:

<u>o</u>

. Pengutipan tidak merugikan kepentingan yang wajar IPB Pengutipan hanya untuk kepentingan pendidikan, penelitian, penulisan karya ilmiah, penyusunan laporan, penulisan kritik atau tinjauan suatu masalah.

N

31

Bogor Agricultura

Hak cipta milik IPB (Institut Pertanian Bogor)

- 2. Dilarang mengumumkan dan memperbanyak sebagian atau seluruh karya tulis ini dalam bentuk apapun tanpa izin IPB
 - b. Pengutipan tidak merugikan kepentingan yang wajar IPB.
- a. Pengutipan hanya untuk kepentingan pendidikan, penelitian, penulisan karya ilmiah, penyusunan laporan, penulisan kritik atau tinjauan suatu masalah.
- 1. Dilarang mengutip sebagian atau seluruh karya tulis ini tanpa mencantumkan dan menyebutkan sumber:

(C) Hak cipta milik IPB (Institut Pertanian Bogor)

Bogor Agricultural

Hak Cipta Dilindungi Undang-Undang







b. Pengutipan tidak merugikan kepentingan yang wajar IPB.

1. Dilarang mengutip sebagian atau seluruh karya tulis ini tanpa mencantumkan dan menyebutkan sumber: a. Pengutipan hanya untuk kepentingan pendiaikan, penelitian, penulisan karya ilmiah, penyusunan laporan, penulisan kritik atau tinjauan suatu masalah.





Hak Cipta Dilindungi Undang-Undang

(C) Hak cipta milik IPB (Institut Pertanian Bogor)

Bogor Agricultural

APENDICES

- 2. Dilarang mengumumkan dan memperbanyak sebagian atau seluruh karya tulis ini dalam bentuk apapun tanpa
 - a. Pengutipan hanya untuk kepentingan pendidikan, penelitian, penulisan karya ilmiah, penyusunan laporan, pe b. Pengutipan tidak merugikan kepentingan yang wajar IPB.

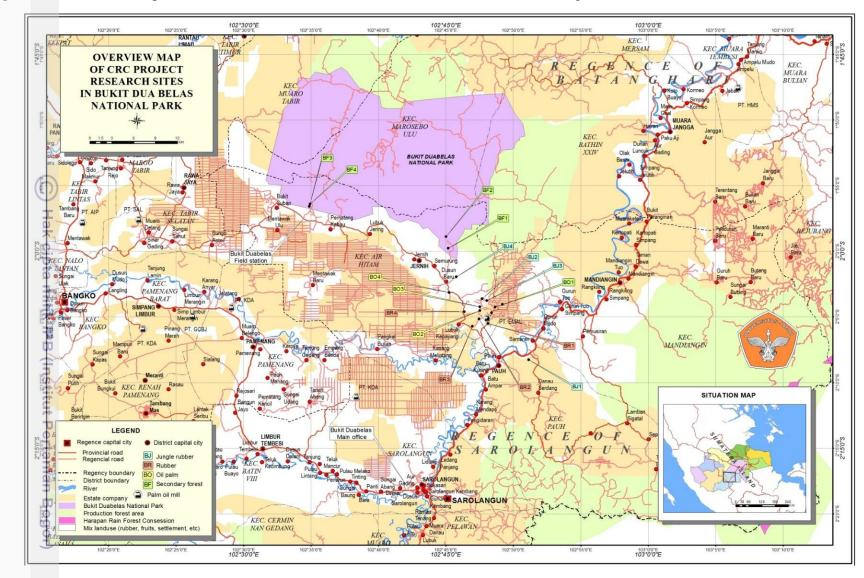
- 1. Dilarang mengutip sebagian atau seluruh karya tulis ini tanpa mencantumkan dan menyebutkan sumber:
- Hak Cipta Dilindungi Undang-Undang

Hak cipta milik IPB (Institut Pertanian Bogor)





Appendix 1 The research plot locations at Bukit Duabelas National Park and the surrounding area



Й Dilarang mengumumkan dan memperbanyak sebagian atau seluruh karya tulis ini dalam bentuk apapun tanp 0 a. Pengutipan hanya untuk kepentingan pendidikan, penelitian, Pengutipan tidak merugikan kepentingan yang wajar IPB penulisan karya ilmiah, penyusunan laporan, σ



Appendix 2 The questionnaire of the scoring system based on Tjitrosoedirdjo *et.al.* (2013)

The questions to assess invasiveness of IPS

lak									
		veed's ability to establish amongst existing plants?	Score						
Cipta Dilindungi Undang-Undang	□ very high	"Seedlings" readily establish within dense vegetation, or amongst thick infestations of other weeds.	3						
Ω	□ high	"Seedlings" readily establish within more open vegetation,	2						
Jili		or amongst average infestations of other weeds.	2						
nd	□ medium	"Seedlings" mainly establish when there has been moderate	1						
jun		disturbance to existing vegetation, which substantially	1						
gi	0	reduces competition. This could include intensive grazing,							
Jnc	0	mowing, raking, clearing of trees, temporary floods or							
an	H	summer droughts.							
<u>Q</u>		"Seedlings" mainly need bare ground to establish, including	0						
Un	<u>c</u> i	removal of stubble/leaf litter. This will occur after major							
dq	disturbances such as cultivation, overgrazing, hot fires,								
ВU	- 1- ··· 2 13	grading, long-term floods or long droughts.	?						
	🗆 don't know		<i>!</i>						
	2 What is the	weed's tolerance to average weed management practices in							
	the land use?	weed's tolerance to average weed management practices in	Score						
	□ very high	Over 95% of weeds survive commonly used weed	3						
	 a very light of very 55% of weeds survive commonly used weed management practices. b high a More than 50% of weeds survive. 								
	Image: mediumLess than 50% of weeds survive.lowLess than 5% of weeds survive.								
-									
	3. What is the reproductive ability of the weed in the land use? Total								
-	- F ::: (0	a+b+c							
	a.Fruiting	b. Seed prod. c. Vegetative							
	\square 1 year 2	$\square Banyak 2 \square Fast \qquad 2 high \qquad 5-6$	3						
	\square 2-3 yrs 1	\Box Sedikit 1 \Box Slow 1 Medium-high 3-4	$\frac{3}{2}$						
	$\Box >3 \text{ yrs} \qquad 0$	$\Box \text{ Tak ada } 0 \Box \text{ None } 0 \text{ Medium-low } 1-2$	1						
	\Box don't know ?	\Box don't know ? \Box Don't know ? low 0	0						
_		Don't know	?						
	-		core						
	natural means								
	a. Flying bi rd s	b. Other wild animals 6,7,8	3						
	common occasion al	2 common 2 3,4,5 1 occasional 1 1,2	2 1						
	unlikely	1occasional11,20unlikely00	0						
	don't know	? don't know ? don't know	0 ?						
	c. Water	d. Wind	•						
	common	2 common 2							
	occasional	1 occasional 1							
	unlikely	0 unlikely 0							
	don't know	? don't know ?							

a. Pengutipan hanya untuk kepentingan pendidikan, penelitian, penulisan karya ilmiah, penyusunan laporan, penulisan kritik atau tinjauan suatu masalah.

gricultural

1. Dilarang mengutip sebagian atau seluruh karya tulis ini tanpa mencantumkan dan menyebutkan sumber:



5. How likely is lo means?	ong-dist	uman	Total a+b+c+d	Score	
a. Deliberate sprea people	d by	b. Accidentally people and vehic	by les	6,7,8	3
common	2	common	2	3,4,5	2
occasional	1	occasional	1	1.2	1
unlikely	0	unlikely	0	0	0
don't know	?	don't know	?	don't know	?
b. Contaminated pr	roduce	d. Domestic/farm animals			
common	2	common	2		
occasional	1	occasional	1		
unlikely	0	unlikely	0		
don't know	?	don't know	?		

The questions to asses impact of IPS

1. Does the w	eed reduce the establishment of desired plants?	Score
lik	The weed stops the establishment of more than 50% of	
>50%	desired plants (e.g. regenerating pasture, sown crops,	
reduction	planted trees, regenerating native vegetation), by preventing	3
(Ir	germination and/or killing seedlings.	
10 - 50%	The weed stops the establishment of between 10% and 50%	2
reduction	of desired plants.	2
< 10%	The weed stops the establishment of less than 10% of	1
reduction	desired plants.	1
None	The weed does not affect the germination and seedling	
None	survival of desired plants.	0
Don't know		?

2. Does the w	eed reduce the yield or amount of desired vegetation?	Score
>50%	The weed reduces crop, pasture or forestry yield, or the	4
reduction	amount of mature native vegetation by over 50%.	
25 - 50%	The weed reduces yield or amount of desired vegetation by	3
reduction	between 25% and 50%.	5
10-25%	The weed reduces yield or amount of desired vegetation by	2
reduction	between 10% and 25%.	2
< 10%	The weed reduces yield or amount of desired vegetation by up	1
reduction	to 10%.	1
	The weed has no effect on growth of the desired vegetation.	
Num	Or the weed may become desirable vegetation at certain times	0
None	of year (e.g. providing useful summer feed), which balances	0
	out its reduction in the growth of other desirable plants.	
Don't know	5 · · · · · · · · · · · · · · · · · · ·	2

Don't know Bogor Agricultural

1. Dilarang mengutip sebagian atau seluruh karya tulis ini tanpa mencantumkan dan menyebutkan sumber: Hak Cipta Dilindungi Undang-Undang



	3. Does the	e weed reduce the quality of products or services obtained	Score
IFOR	from the	land use?	
Hak Cipta Dilindungi Undang-Undang 1 Dilarana menautin sebaaian atau seluruh barwa tulis ini tanna mencantumban dan menyehutba	high	The weed severely reduces product quality such that it cannot be sold. This may be due to severe contamination, toxicity, tainting and/or abnormalities (chemical and/or physical). For native vegetation, the weed severely reduces biodiversity (plants and animals) such that it is not suitable for nature conservation and/or nature-based tourism. For urban areas, the weed causes severe structural damage to physical infrastructure such as buildings, roads and footpaths.	3
ungi Undang-Undang	medium Hak cipt	The weed substantially reduces product quality such that it is sold at a much lower price for a low grade use. For native vegetation, the weed substantially reduces biodiversity such that it is given lower priority for nature conservation and/or nature-based tourism. For urban areas, the weed causes some structural damage to physical infrastructure such as buildings, roads and footpaths.	2
ang	low low none	he weed slightly reduces product quality, lowering its price but still passing as first grade product. For native vegetation, the weed has only marginal effects on biodiversity but is visually obvious and degrades the natural appearance of the landscape. For urban areas, the weed causes negligible structural damage, but reduces the aesthetics of an area through untidy visual	1
5	sti	appearance and/or unpleasant odour.	
5	_	The weed does not effect the quality of products or services.	0
	don't know		?
2 .			~
2		e weed restrict the physical movement of people, animals,	Score
	<u>0</u>	machinery and/or water?	2
	high 5	Weed infestations are impenetrable throughout the year, preventing the physical movement of people, animals, vehicles, machinery and/or water.	3
	medium 9	Weed infestations are rarely impenetrable, but do significantly slow the physical movement of people, animals, vehicles,	2
	low	machinery and/or water throughout the year. Weed infestations are never impenetrable, but do significantly slow the physical movement of people, animals, vehicles,	1
-		machinery and/or water at certain times of the year or provide a minor obstruction throughout the year.	
	none	machinery and/or water at certain times of the year or provide a minor obstruction throughout the year. The weed has no effect on physical movement.	0

Bogor Agricultural

2. Dilarang mengumumkan dan memperbanyak sebagian atau seluruh karya tulis ini dalam bentuk apapun tanpa izin IPB. a. Pengutipan hanya untuk kepentingan pendidikan, penelitian, penulisan karya ilmiah, penyusunan laporan, penulisan kritik atau tinjauan suatu masalah.
 b. Pengutipan tidak merugikan kepentingan yang wajar IPB.



	lencing the num	nan or animal h	ealth?	Score		
High The wee	ed is highly toxi	ic and frequent	y causes death and/or	3		
	llness in people					
	•	÷	ant physical injuries	2		
	-	-	ant illness (chronic			
-			stock, and/or native			
	, occasionally r	-		1		
			uries or mild illness in	1		
			with no lasting effects.	0		
Don't know		ct the health of	annuals of people.	0 ?		
				4		
6. Does the weed have	e major, positivo	e or negative ef	fects on environmental	health?		
	major	major		Don't know		
Hak	positive	negative	no effect			
C	effect	effect				
Score $(a) - (f)$.	-1	1	0 ?)		
(a). food/shelter ?	Invasive pl	ants influence	negatively i.e. Digitaria	a ciliaris		
	which beca	me the host of	blast on rice, whereas	Cassia		
I İİ	cobanensis	, Antigonon lep	otopus, Turnera subulat	ta,		
T	Euphorbia	Euphorbia heterophylla was influence possitively, they				
σ	provide ne	provide nectar for insect parasitoids of caterpillars bag				
lik IPB (Ins	(Metisa pla	(Metisa plana, Pteroma pendula, Mahasena corbeti) which				
TO INTERNET	1 1			/		
t t	attacks pal	m.		,		
(b) fire regime?	These section	on include cha	nges on frequency, inte	nsity and /		
et al la constante de la constante de la constante de la constante de la constante de la constante de la consta	These section or timing o	on include cha f fire. For exan	nple, the invasion of Ch	nsity and /		
et al la constante de la constante de la constante de la constante de la constante de la constante de la consta	These section or timing o odorata in	on include cha f fire. For exan secondary fore		nsity and /		
b) fire regime?	These secti or timing o <i>odorata</i> in susceptible	on include cha f fire. For exan secondary fore	nple, the invasion of <i>Ch</i> st fires that make them	nsity and / hromolaen		
(b) fire regime? Pertonincrease nutrient	These secti or timing o <i>odorata</i> in susceptible Leguminos	on include cha f fire. For exan secondary fore ae seperti Acad	nple, the invasion of <i>Cl</i> st fires that make them <i>ia nilotica</i> meningkatk	nsity and / hromolaen		
(b) fire regime? Pertonincrease nutrient	These secti or timing o <i>odorata</i> in susceptible Leguminos kandungan	on include cha f fire. For exan secondary fore ae seperti Acad unsur hara tan	nple, the invasion of <i>Cl</i> st fires that make them <i>cia nilotica</i> meningkatk ah, walupun menguntu	nsity and / hromolaen an ngkan bagi		
(b) fire regime? Pertonincrease nutrient	These secti or timing o <i>odorata</i> in susceptible Leguminos kandungan pertanian, t	on include cha f fire. For exan secondary fore ae seperti Acad unsur hara tan tetapi memfasil	nple, the invasion of <i>Cl</i> st fires that make them <i>ia nilotica</i> meningkatk ah, walupun menguntur itasi invasi gulma lain,	nsity and / hromolaen an ngkan bagi seperti		
(b) fire regime? (c) increase nutrient evels?	These secti or timing o <i>odorata</i> in susceptible Leguminos kandungan pertanian, t <i>Thespesia</i>	on include cha f fire. For exan secondary fore a seperti Acad unsur hara tan tetapi memfasil lampas, Bidens	nple, the invasion of <i>Ch</i> st fires that make them <i>cia nilotica</i> meningkatk ah, walupun menguntur itasi invasi gulma lain, <i>biternata</i> , Aciranthes a	nsity and / aromolaen an ngkan bagi seperti aspera dsb.		
et al la constante de la constante de la constante de la constante de la constante de la constante de la consta	These section or timing o odorata in susceptible Leguminos kandungan pertanian, t <i>Thespesia</i> Leguminos	on include cha f fire. For exan secondary fore as seperti Acad unsur hara tan tetapi memfasil ampas, Bidens as such as Aca	nple, the invasion of <i>Ch</i> st fires that make them <i>cia nilotica</i> meningkatk ah, walupun menguntur itasi invasi gulma lain, <i>biternata</i> , Aciranthes <i>a</i> <i>cia nilotica</i> increase the	nsity and / aromolaen an ngkan bagi seperti aspera dsb. e nutrient		
(c) fire regime? (c) increase nutrient evels?	These secti or timing o odorata in susceptible Leguminos kandungan pertanian, t <i>Thespesia</i> Leguminos soil, even t	ion include chan f fire. For exan secondary fore as seperti Acad unsur hara tan tetapi memfasil lampas, Bidens sa such as Aca hough favorabl	nple, the invasion of <i>Ch</i> st fires that make them <i>cia nilotica</i> meningkatk ah, walupun menguntur itasi invasi gulma lain, <i>biternata</i> , Aciranthes <i>a</i> <i>cia nilotica</i> increase the e to agriculture, but it's	nsity and / aromolaen an ngkan bagi seperti aspera dsb. e nutrient s facilitate		
(c) increase nutrient evels?	These secti or timing o <i>odorata</i> in susceptible Leguminos kandungan pertanian, t <i>Thespesia</i> Leguminos soil, even t the invasio	ion include chan f fire. For exam secondary fore as seperti Acad unsur hara tan tetapi memfasil dampas, Bidens as such as Aca hough favorabl n of other weed	nple, the invasion of <i>Ch</i> st fires that make them <i>cia nilotica</i> meningkatk ah, walupun menguntun itasi invasi gulma lain, <i>biternata</i> , Aciranthes a <i>cia nilotica</i> increase the e to agriculture, but it's ls, such as <i>Thespesia la</i>	nsity and / aromolaen an ngkan bagi seperti aspera dsb. e nutrient s facilitate		
b) fire regime? (c) increase nutrient evels? (d) Soil salinity?	These secti or timing o <i>odorata</i> in susceptible Leguminos kandungan pertanian, t <i>Thespesia</i> Leguminos soil, even t the invasio <i>Bidens bite</i>	on include chan f fire. For exam secondary fore as seperti Acad unsur hara tan tetapi memfasil lampas, Bidens as such as Aca hough favorabl n of other weed prnata, Acirant	nple, the invasion of <i>Ch</i> st fires that make them <i>cia nilotica</i> meningkatk ah, walupun menguntur itasi invasi gulma lain, <i>biternata</i> , Aciranthes a <i>cia nilotica</i> increase the e to agriculture, but it's ls, such as <i>Thespesia la</i> hes aspera, etc.	nsity and / aromolaen an ngkan bagi seperti aspera dsb. e nutrient s facilitate		
(b) fire regime? (c) increase nutrient evels? (d) Soil salinity?	These secti or timing o odorata in susceptible Leguminos kandungan pertanian, t <i>Thespesia</i> Leguminos soil, even t the invasio <i>Bidens bite</i> Does the w	ion include cha f fire. For exan secondary fore a seperti Acad unsur hara tan tetapi memfasil lampas, Bidens a such as Aca hough favorabl n of other weed ernata, Acirant reed increase so	nple, the invasion of <i>Ch</i> st fires that make them <i>cia nilotica</i> meningkatk ah, walupun menguntun itasi invasi gulma lain, <i>biternata</i> , Aciranthes a <i>cia nilotica</i> increase the e to agriculture, but it's ls, such as <i>Thespesia la</i>	nsity and / aromolaena ngkan bagi seperti aspera dsb. e nutrient s facilitate		
(b) fire regime? (c) increase nutrient (c) Soil salinity? (d) Soil stability?	These secti or timing o <i>odorata</i> in susceptible Leguminos kandungan pertanian, t <i>Thespesia</i> Leguminos soil, even t the invasio <i>Bidens bite</i> Does the w waterways	ion include chai f fire. For exan secondary fore a seperti Acad unsur hara tan tetapi memfasil lampas, Bidens ae such as Aca hough favorabl n of other weed ernata, Acirant geed increase so	nple, the invasion of <i>Ch</i> st fires that make them <i>cia nilotica</i> meningkatk ah, walupun menguntur itasi invasi gulma lain, <i>biternata</i> , Aciranthes <i>a cia nilotica</i> increase the e to agriculture, but it's ls, such as <i>Thespesia la</i> hes aspera, etc. bil erosion, or silting of	nsity and / aromolaena ngkan bagi seperti aspera dsb. e nutrient s facilitate umpas,		
(b) fire regime? (c) increase nutrient evels? (d) Soil salinity?	These secti or timing o <i>odorata</i> in susceptible Leguminos kandungan pertanian, t <i>Thespesia</i> Leguminos soil, even t the invasio <i>Bidens bite</i> Does the w waterways Does the w	ion include chai f fire. For exan secondary fore as seperti Acad unsur hara tan tetapi memfasil dampas, Bidens as such as Aca hough favorabl n of other weed ernata, Acirant reed increase so ? reed substantial	nple, the invasion of <i>Ch</i> st fires that make them <i>cia nilotica</i> meningkatk ah, walupun menguntun itasi invasi gulma lain, <i>biternata</i> , Aciranthes a <i>cia nilotica</i> increase the e to agriculture, but it's ls, such as <i>Thespesia la</i> hes aspera, etc. bil erosion, or silting of ly raise or lower the so	nsity and / aromolaena an ngkan bagi seperti aspera dsb. e nutrient s facilitate umpas, il water		
(c) fire regime? (c) increase nutrient evels? (d) Soil salinity? (e).Soil stability?	These secti or timing o <i>odorata</i> in susceptible Leguminos kandungan pertanian, t <i>Thespesia</i> Leguminos soil, even t the invasio <i>Bidens bite</i> Does the w waterways Does the w	ion include chai f fire. For exan secondary fore as seperti Acad unsur hara tan tetapi memfasil dampas, Bidens as such as Aca hough favorabl n of other weed ernata, Acirant reed increase so ? reed substantial	nple, the invasion of <i>Ch</i> st fires that make them <i>cia nilotica</i> meningkatk ah, walupun menguntur itasi invasi gulma lain, <i>biternata</i> , Aciranthes <i>a cia nilotica</i> increase the e to agriculture, but it's ls, such as <i>Thespesia la</i> hes aspera, etc. bil erosion, or silting of	nsity and / aromolaena an ngkan bagi seperti aspera dsb. e nutrient s facilitate umpas, il water		
(b) fire regime? (c) increase nutrient (c) Soil salinity? (d) Soil stability?	These section or timing of odorata in susceptible Leguminos kandungan pertanian, t <i>Thespesia</i> Leguminos soil, even t the invasio <i>Bidens bite</i> Does the w waterways Does the w table comp negative?	ion include chai f fire. For exan secondary fore as seperti Acad unsur hara tan tetapi memfasil dampas, Bidens as such as Aca hough favorabl n of other weed ernata, Acirant reed increase so ? reed substantial	nple, the invasion of <i>Ch</i> st fires that make them <i>cia nilotica</i> meningkatk ah, walupun menguntun itasi invasi gulma lain, <i>biternata</i> , Aciranthes a <i>cia nilotica</i> increase the e to agriculture, but it's ls, such as <i>Thespesia la</i> hes aspera, etc. bil erosion, or silting of ly raise or lower the so	nsity and / aromolaena an ngkan bagi seperti aspera dsb. e nutrient s facilitate umpas, il water		

1. Dilarang mengutip sebagian atau seluruh karya tulis ini tanpa mencantumkan dan menyebutkan sumber: Hak Cipta Dilindungi Undang-Undang

b. Pengutipan tidak merugikan kepentingan yang wajar IPB. a. Pengutipan hanya untuk kepentingan pendidikan, penelitian, penulisan karya ilmiah, penyusunan laporan, penulisan kritik atau tinjauan suatu masalah.

Bogor Agricultural



The questions to asses potential distribution of IPS

-		t of the land use is suitable for the weed?	Score
H	>80% of land use	The weed has a potential to spread to more than 80% of the land use	10
Hak Cipta	60-80% of land use	The weed has a potential to spread to between 60% and 80% of the land use	8
ota Dil	40-60% of land use	The weed has a potential to spread to between 40% and 60% of the land use	6
ilindu	20-40% of land use	The weed has a potential to spread to between 20% and 40% of the land use	4
ungi l	10-20% of land use	The weed has a potential to spread to between 10% and 20% of the land use	2
Jndang-	5-10% of land use	The weed has a potential to spread to between 5% and 10% of the land use	1
Ċ	1-5% of land use	The weed has a potential to spread to between 1% and 5% of the land use	0,5
Indang	unsuited land use	The weed is not suited to growing in any part of the land use	0
Q	don't know		?

The questions to assess control cost of IPS

1. How detectable is the we	eed	!?		Total $(a+b+c+d)$	Score		
(a). Height at maturity		(b). Shoot growth present		7 or 8	3		
□ <0,5 m	2	\Box < 4 months	2	5 or 6	2		
$\Box 0,5-2 m$	1	$\Box 4 - 8$ months	1	3 or 4	1		
$\square > 2 m $	0	$\Box > 8$ months	0	0,1 or 2	0		
🗆 don't know	?	\Box don't know	?		?		
(d). Pre-reproductive height in							
(c) Distinguishing features							
σ		vegetation					
non descript	2	□ below canopy	2				
□ sometimes distinct	1	□ similar height	1				
□ always disticnt	0	□ above canopy	0				
\Box don't know	?	🗆 don't know	?				
2. What is general accessib	oili	ty of known infestations?			Score		
□ low Most in	nfes	station sites difficult to access	5		2		
□ medium Most in	nfes	station sites readily accessible	e		1		
□ high All infe	5						
□ none Not kno	OW	n to be present			0		
□ don't know					?		

Bogor Agricultural

2. Dilarang mengumumkan dan memperbanyak sebagian atau seluruh karya tulis ini dalam bentuk apapun tanpa izin IPB b. Pengutipan tidak merugikan kepentingan yang wajar IPB.

a. Pengutipan hanya untuk kepentingan pendidikan, penelitian, penulisan karya ilmiah, penyusunan laporan, penulisan kritik atau tinjauan suatu masalah.

1. Dilarang mengutip sebagian atau seluruh karya tulis ini tanpa mencantumkan dan menyebutkan sumber:



-	is control of the weed, using techniques which Score ficacy and minimise off-target damage?	
(a). Chemicals, fuel equipment operation	(b) Labor costs $(1)m(an(a+b)) \sim c$	en 0 & 8
very high	$4 \Box$ very high 4	2
□ high □ medium	$\begin{array}{cccc} 3 & \Box & \text{high} & 3 & \Box & \text{don't know} \\ 2 & \Box & \text{medium} & 2 \end{array}$?
□ low	$1 \Box \text{low} \qquad 1$	
□ not applicable	$0 \square$ not applicable 0	
□ don't know	? \Box don't know ?	
4. What is the likely at risk?	v level of cooperation from landholders within the land use	Score
	eed control is rarely undertaken in the land use. Cost of	2
	ntrol is beyond the financial and technical capacity of adholders.	2
And a second second second second second second second second second second second second second second second	ontrol of the weed will require a significant change in	
E the	isting weed management practices, but this will be within e financial and technical capacity of landholders.	1
nign	ontrol of the weed will require minimal change in existing	0
□ udon't know	eed management practices.	?
(In:		
and the second sec	sess the real distribution of IPS area of the land use is currently infested by the weed?	Score
$\square \ge 80\%$ of land use	The weed infests more than 80% of the land use	10
□ 60-80% of land use		8
\square $\frac{40}{2}$ -60% of land use	The weed infests between 40% and 60% of the land use.	6
\square 20-40% of land use		4
$\square 10-20\% \text{ of land use}$ $\square 5-10\% \text{ of land use}$	The weed infests between 10% and 20% of the land use The weed infests between 5% and 10% of the land use	2 1
\square Ψ -5% of land use	The weed infests between 1% and 5% of the land use	0,5
$\Box < 1\%$ of land use	The weed is present in the land use but infests less than 1%	0,1
 0% of land use built in 20-40% of board 	1	2
 0% lahan terinvas dan 10-20% of board 	ⁱ The weed is not known to be present in the land use but does infest between 10% and 20% of the Board area	1
 0% of land use built in 5-10% of board 	The weed is not known to be present in the land use, but does infest between 5% and 10% of the Board	0,5
□ 0% of land use bu in 1-5% of board	1	0,1
1.3% of board 0% of land use built 1% of board	but does infest $<1\%$ of Board. Or the species is not	0,05
■0% of board ■ don't know	naturalised in the Board but is cultivated (e.g. olives) The species is not known to be present in the Board	0 ?
or .		•
A		
Agricultura		
CL		

1. Dilarang mengutip sebagian atau seluruh karya tulis ini tanpa mencantumkan dan menyebutkan sumber: Hak Cipta Dilindungi Undang-Undang

a. Pengutipan hanya untuk kepentingan pendidikan, penelitian, penulisan karya ilmiah, penyusunan laporan, penulisan kritik atau tinjauan suatu masalah.

b. Pengutipan tidak merugikan kepentingan yang wajar IPB.



2. Dilarang mengumumkan dan memperbanyak sebagian atau seluruh karya tulis ini dalam bentul	b. Pengutipan tidak merugikan kepentingan yang wajar IPB.	a. Pengutipan hanya untuk kepentingan pendidikan, penelitian, penulisan karya ilmiah, penyusu	1. Dilarang mengutip sebagian atau seluruh karya tulis ini tanpa mencantumkan dan menyebutkar	
ıruh karya tulis ini dalam bentuk apapun tanpa izin IP		penulisan karya ilmiah, penyusunan laporan, penulisan	ncantumkan dan menyebutkan sumber:	

2. \	What is the pat		ed's distribution across the			Score
, n	widespread		l occurs in large and smal	l infes	stations across	2
	, in the spin of the		ne Board area			-
	evenly scattered		l occurs as discrete, mainl	ly sma	Il infestations	1
	e (enirg sector)	across mu	ich of the Board area			-
			d is localised to 1-2 hun			
	restricted		he weed is not known to l	be nati	uralised in the	0
		Board are				
	not present	The speci	es is not known to be pres	sent in	the Board	0
	don't know					?
			ce scoring system			
		are targeted c	ontrol treatments applied	to infe	stations of	Score
	the weed?					Score
	low ≍ 🛛	More than 25%	of weeds survive annual	target	ed treatment/s	3
			weeds survive annual targ	-		2
			eeds survive annual targe			1
		-	eeds survive annual targe			0
	don't know	1				?
	×					-
2.	What is the r	ninimum time	e period for reproduction	n of s	sexual or	G
	vegetative pro		1 1			Score
	< 1 months		neration time <1 month.			3
	<1 months		neration time 1-12 months	5.		2
	< 2 years	Minimum generation time 12-24 months.				
	> 2 years		neration time >24 months			0
	don't know	0				?
						-
3.	What is the m	aximum longe	evity of sexual or vegetati	ve pro	pagules?	Score
	a di se di s		getative propagules can re-			2
	> 5 years	least 5 years				2
_ ,		Sexual or veg	getative propagules can rea	main c	lormant for 2-	1
	2 – 5 years	5 years.				1
_	< 2	Sexual or ve	getative propagules rema	in dor	mant for less	0
	< 2 years	than 2 years				0
	don't kn ow					?
			gules to continue to arri	ve	Total (a +b)	Score
	at control sites.		nfestations?		Fotal (u + b)	Beore
(a).	. Long-distance	-	(b).Grown		4	3
	by natural m	eans			т	5
	frequent	2	\Box commonly planted	2	2-3	2
	occasional	1	\Box occasionally planted	1	1	1
	rare	0	\Box not planted	0	0	0
	don't know	?	\Box don't know	?	Don't know	?
	00					
	<u>í</u>					
	Ō					
	r					
	ogor Agricultura					
	6					
	JL					
	0					
	10					
	Ē					
	$\boldsymbol{\omega}$					

an kritik atau tinjauan suatu masalah.

IPB.



mengutip

Hak Cipta Dilindungi Undang-Undang

Ω.

00 LEGEND 0 200 1J1-2 Clidemia hirta இதி ABU EF1-2 1-2 6 Dicranopteris linearis Melastoma affine Scleria ciliaris 0 Taenitis blechnoides CD 84 GH3-4 20 Tetracera indica On ø 30 30 Plot 50m x 50m OR. EF5-6 CD 5-6 IJ5-6 0 0 U D 20 20 In 0 0 CD7-8 EF7-8 GHT IJ7-8 10 O Do 6 0 0 9-10 GH9 1.6 119-1 5 10 15 Meters 5 Appendix 4 The distribution pattern of IPS at rubber plantation plot LEGEND 50 Axonopus compressus Borreria alata Borreria alata (dry) Breynia insulana Breynia stipitata Centhoteca lappacea Clidemia hirta Clidemia hirta (dry) Cyrtococcum acrescens Cyrtococcum patens 0 R Dianella ensiflora 30 Dicranopteris linearis COM SO Dicranopteris linearis (dry) 800 Imperata cylindrica Macaranga triloba Melastom a affine 20 Mussaenda frondosa Paspalum conjugatum Paspalumm dilatatum 1 Scleria ciliaris 07 Scleria ciliaris (dry) Stenochlaena palustris Stenochlaena palustris (dry) Day Taenitis blechnoides Tetracera scandens Uncaria cordata Plot 50 m x 50 m 20 30 40 50 10 5 10 15 Meters 0 ricultura

Appendix 3 The distribution pattern of IPS at jungle rubber plot

Dilarang mengumumkan dan memperbanyak sebagian atau seluruh karya tulis ini dalam bentuk apapun tanpa izin IPB 0 Pengutipan tidak merugikan kepentingan yang wajar IPB.


Pengutipan hanya untuk kepentingan pendidikan, penelitian, penulisan karya ilmiah, penyusunan laporan, penulisan kritik atau tinjauan suatu masalah.

sebagian atau seluruh karya tulis ini tanpa mencantumkan dan menyebutkan sumber

N



Ω.



Appendix 5 The distribution pattern of IPS at oil palm plantation plot



Dilarang mengutip sebagian atau seluruh karya tulis ini tanpa mencantumkan dan menyebutkan sumber:

Pengutipan hanya untuk kepentingan pendidikan, penelitian, penulisan karya ilmiah, penyusunan laporan, penulisan kritik atau tinjauan suatu masalah.

Bogor Agricultura

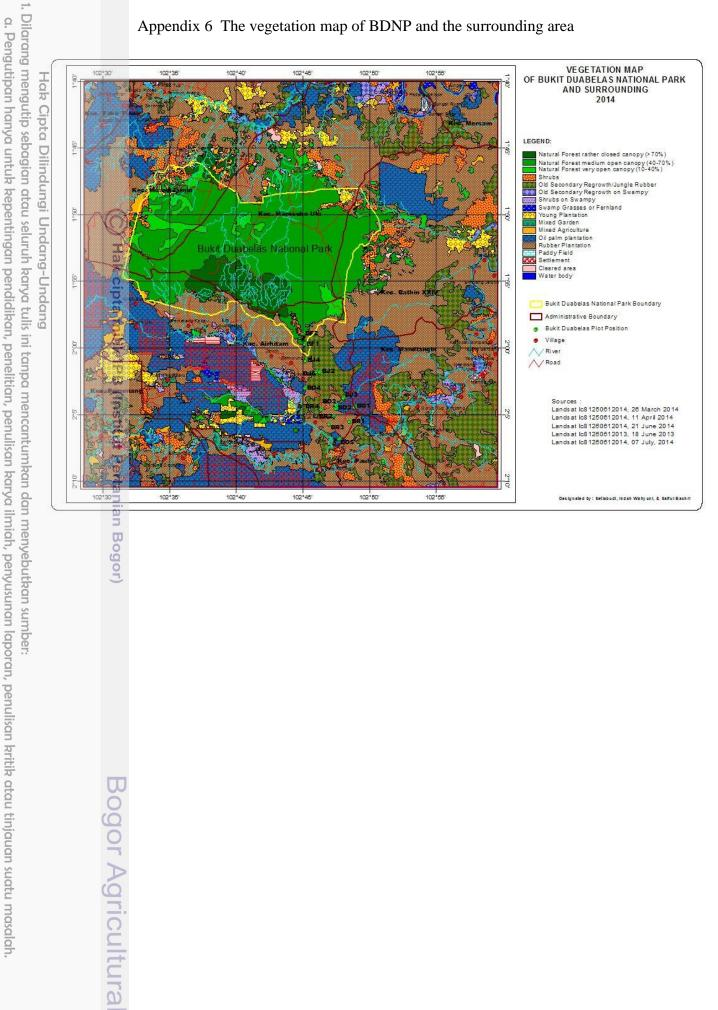


Ы

0

Pengutipan tidak merugikan kepentingan yang wajar IPB.

Dilarang mengumumkan dan memperbanyak sebagian atau seluruh karya tulis ini dalam bentuk apapun tanpa izin IPB



45

- 2. Dilarang mengumumkan dan memperbanyak sebagian atau seluruh karya tulis ini dalam bentuk apapun tanpa izin IPB
 - b. Pengutipan tidak merugikan kepentingan yang wajar IPB.
- 1. Dilarang mengutip sebagian atau seluruh karya tulis ini tanpa mencantumkan dan menyebutkan sumber:
- a. Pengutipan hanya untuk kepentingan pendidikan, penelitian, penulisan karya ilmiah, penyusunan laporan, penulisan kritik atau tinjauan suatu masalah.





Hak Cipta Dilindungi Undang-Undang

(C) Hak cipta milik IPB (Institut Pertanian Bogor)

Bogor Agricultural



<u>o</u>

CURRICULUM VITAE

The author is a girl, the second child from three children of Mr. Sutrisno and Mrs. Maryuni. She was born on 11 May 1987 in Bogor, West Java. In 2002, she was graduated from junior high school of SMP Negeri 6 Bogor and senior high school of SMU Negeri 2 Bogor in 2005, all in Bogor, West Java. She was continued her study at Department of Biology, Faculty of Mathematics and Natural Science, Bogor Agricultural University in Bogor and graduated in 2010.

Since 2010, she was employed by Herbarium BIOTROP, The Southeast Asian Regional Centre for Tropical Biology – SEAMEO BIOTROP. In 2012, she was admitted to degree of the Graduate School of Bogor Agricultural University (SPS-IPB) in Bogor, West Java, and studying in Plant Ecology from the study program of Plant Biology. In conducting the research thesis, she received the research grant from the EFForTS project (Ecological and Socioeconomic Functions of Tropical Lowland Rainforest Transformation Systems) through Dr. Sri Sudarmiyati Tjitrosoedirdjo.

A paper on "Observation on the Development of Important Weeds and Invasive Alien Plant Species in Indonesia" was presented on The 24th Asia-Pacific Weed Science Society Conference, 22 – 25 October 2013 in Bandung, West Java. Herpaper has appeared in its proceedings. Another paper on "Inventory of Invasive Plant Species in Bukit Duabelas, Jambi, Sumatra" was presented and submitted into the proceedings of The International Conference on Biosciences (ICoBio) 2015, which was held on 5 - 7 August 2015, in Bogor, West Java. And the article on "Distribution of Invasive Plant Species in Different Land-Use Systems in Sumatra, Indonesia" was submitted in Journal of BIOTROPIA.

Bogor

Bogor Agricultu

Dilarang mengumumkan dan memperbanyak sebagian atau seluruh karya tulis ini dalam bentuk apapun tanpa izin IPB

Pengutipan hanya untuk kepentingan pendidikan, penelitian, penulisan karya ilmiah, penyusunan laporan, penulisan kritik atau tinjauan suatu masalah.

Dilarang mengutip sebagian atau seluruh karya tulis ini tanpa mencantumkan dan menyebutkan sumber:

Hak Cipta Dilindungi Undang-Undang